Lichfield District Council

Employment land availability assessment 2019

July 2019



Prepared by Lichfield District Council

district scouncil
www.lichfielddc.gov.uk

Contents

Foreword	3
1. Introduction & purpose of the assessment	4
2. Context and baseline	5
3. Methodology	6
Stage 1: Identification of sites and broad locations	7
Stage 2: Site/broad location assessment	9
Stage 3: Assessment review	13
4. Assessment review and final evidence base: conclusions	15
Appendix A: LAA Panel	17
Appendix B: Site assumptions	18
Appendix C: Site assessments	21
Appendix D: Assessment maps	43

Foreword

The Employment land availability assessment (ELAA) is an evidence base and monitoring document which will be published annually as part of the Council's suite of monitoring documents. The ELAA assist in identifying sites which could have the potential for employment development and estimates their potential capacity in terms of uses, floor space and number of jobs. The ELAA also considers those sites which are allocated through the local plan and/or have planning permission for employment uses.

This is the fourth edition of the ELAA which covers the period between 1 April 2018 and 31 March 2019. The ELAA will be updated annually alongside the <u>Strategic housing land availability assessment</u> (SHLAA), <u>Authority monitoring report</u> (AMR) and <u>Five year housing land supply paper</u> as part of the District Council's suite of monitoring documents.

The ELAA forms part of the evidence base for the production of the Local Plan. The policies and proposals within the Local Plan relating to employment development will be based on a range of evidence and considerations of which this assessment is only one.

ELAA Disclaimer

The inclusion of a site in this assessment <u>does not</u> indicate that it will be allocated or successfully obtain planning permission for a particular use. Similarly, the none-inclusion of a site in the assessment does not in any way preclude future development, providing it meets the planning policy framework that exists at the time a site comes forward.

1. Introduction & purpose of the assessment

- 1.1 The National Planning Policy Framework (NPPF) requires authorities to prepare land availability assessments in respect of housing and employment land as part of the evidence base supporting the local plan. This document is the employment land availability assessment (ELAA). Both the ELAA and Strategic housing land availability assessment (SHLAA) for Lichfield District have been prepared using a consistent methodology but are presented in separate documents for ease of reference.
- 1.2 The ELAA should be used to establish the realistic assumptions about the availability, suitability and likely economic viability of land for employment development within the plan period to establish if there are sufficient sites to meet the established needs for the district.
- 1.3 The ELAA will be a key document in monitoring the delivery of employment land and the ongoing supply required to meet the targets set through the local plan. As such the ELAA will have the following five core outputs:
 - A list of all sites and broad locations assessed, cross references to maps showing locations and boundaries of specific sites;
 - An assessment of each site or broad location identified for employment uses, in the terms of its suitability for development, availability and achievability;
 - The potential type and quantity of employment use(s) that could be delivered on each identified site including an estimation of the number of jobs which could be delivered;
 - Constraints on the delivery of identified sites and any recommendations on how or when these could be overcome; and
 - An assessment of the overall availability of employment land supply versus the identified needs.
- 1.4 This assessment considers the availability of land for economic development within the 'B' use classes as defined by the Use Classes Order. These are; B1 (a) Offices; B1 (b) research and development; B1 (c) light industry; B2 general industry and B8 storage and distribution.
- 1.5 The Council is currently at the early stages of its Local Plan Review which provided a good opportunity to review the land availability assessment methodology. This revision exercise was consulted upon with the land availability assessment panel, details of the panel are set out at Appendix A.

2. Context and baseline

- 2.1 The Lichfield District <u>Local Plan Strategy</u> was adopted on 17 February 2015 and sets the spatial strategy for development within Core Policy 1 (The Spatial Strategy). In terms of employment development the spatial strategy seeks to promote greater opportunities for high value employment by providing a balanced portfolio of employment land. This seeks to focus employment growth to existing employment areas, particularly within Burntwood, Fradley and Lichfield city. Core Policy 7 (Employment & Economic Development) sets out the requirement for 79.1 hectares of new and redeveloped land for employment development plus an additional 10 hectares for flexibility.
- 2.2 Following the Local Plan Strategy the Council has prepared a <u>Local Plan Allocations</u> document which forms the second part of the local plan and is in effect the 'delivery vehicle' for the local plan and allocates sufficient land to meet the requirements set out within the local plan strategy. The Local Plan Allocations document was independently examined in September 2018 and the <u>inspector's report</u> was published in April 2019. The Local Plan Allocations document was adopted in July 2019.
- 2.3 In addition to the work on the Local Plan Allocations document, the Council has begun to progress work on a review of the Local Plan. The Local Plan Review began with the Scope, Issues and Options document in spring 2018. This was followed with consultation on the Preferred Options and Policy Directions document in early 2019. The Preferred Options and Policy Directions document identifies the preferred approach to the delivery of sites for employment development with the focus being on the existing employment areas at Burntwood, Fradley and Lichfield. Whilst the document includes this policy direction it has no0t yet established the level of growth which will need to be planned for. The Council is in the process of undertaking this evidence and this will form an important part of future plan making.
- 2.4 The ELAA will form part of the evidence supporting the progression of the Local Plan Review and the monitoring of the current local plan.

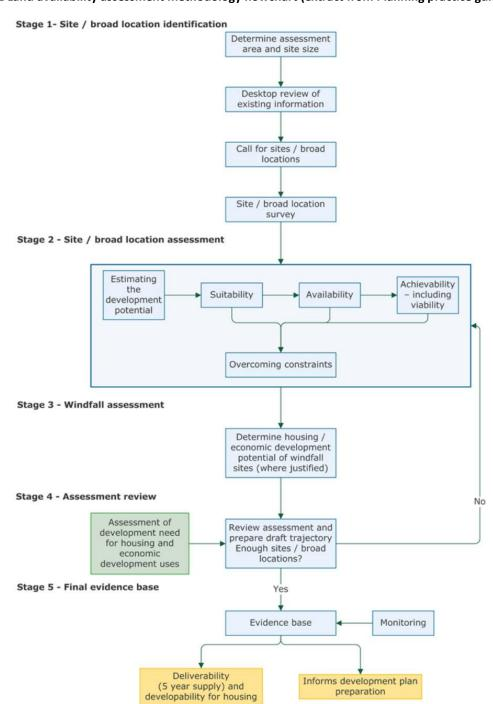
Data baseline

- 2.5 The base date for this ELAA is the 2018-2019 monitoring year. As such sites which have the benefit of planning permission up to the 31 March 2019 have been included within the. Where sites have been submitted to the council through the 'call for sites' or through consultation upon the local plan any information received up to the end of March 2019 has been taken account of within the assessment.
- 2.6 Alongside the ELAA the Council has prepared an Employment land small sites and completions schedule. This details all sites which have been recorded as completed between 2008 and 2029 and those small sites which have planning permission which fall below the thresholds set out within section 3 of this assessment. Together the ELAA and small site and completions schedule provide a comprehensive picture of the potential employment land supply within the district.
- 2.7 The data within this ELAA and the <u>small sites and completions schedule</u> is up to date as of the 1st April 2019. Information submitted after the data baseline will be recorded within the Council's databases and published within the next edition of the ELAA.

3. Methodology

- 3.1 This section sets out the methodology which will be used for the land availability assessment. The approach is consistent with the guidance provided within the National Planning Practice Guidance (PPG).
- 3.2 Figure 3.1 (below) is extracted from the PPG and illustrates the approach which is used for land availability assessments. The following section details the approach to be taken under each step of the methodology. The PPG relating to land availability assessment was update din July 2019.

Figure 3.1 Land availability assessment methodology flowchart (extract from Planning practice guidance)



3.3 Each sub heading within the following section relates to a corresponding paragraphs within the PPG and sets out how the Council's land availability assessment adhere to the guidance.

Stage 1: Identification of sites and broad locations What geographical area should the assessment cover?

3.4 The PPG states that the geographical area covered by the assessment should be consistent with the plan-making area. This assessment will cover the administrative area of Lichfield District.

Who can plan makers work with?

- 3.5 The PPG suggests land availability assessments should be prepared working with other local planning authorities within the relevant HMA and FEMA. As noted above the land availability assessments will be prepared having regard with assessments undertaken by neighbouring authorities to ensure a broadly consistent approach is used. Alongside this the PPG also states that a range of stakeholders should be involved in plan preparation which includes the evidence base in relation to land availability assessments.
- 3.6 The district council uses a panel approach for the land availability assessments. This has meant that a number of stakeholders have been involved with the formulation of the assessments' methodology and are asked each year to contribute to the production of the document. The 'panel' is a joint group shared by Lichfield District and Cannock Chase District Councils. The membership of the SHLAA panel is set in detail at Appendix A and conforms to the guidance within the PPG in terms of the stakeholders recommended to be involved in the production of this element of the evidence base. It should be noted that whilst the two authorities share a joint panel both authorities carry out their own assessment within their administrative areas which allows for the assessments to be locally distinctive.

Can the assessment be constrained by the need for development?

3.7 The PPG is clear that the assessments should identify all sites and broad locations to provide an audit of available land regardless of the quantum of development needed. The process of the assessment will, however, provide the information to enable the identification of sites and locations suitable for the required development in the Local Plan.

What sizes of site or broad locations can be considered for assessment?

- 3.8 The PPG states that plan makers will need to assess a range of different site sizes from small-scale sites to opportunities for large-scale. The PPG advocates that the land availability assessments should consider economic development sites of 0.25 hectares (or 500m² of floor space) and above.
- 3.9 Previously Lichfield District's land availability assessments have not employed such a threshold and have identified all sites regardless of size. Following a review of the land availability assessment methodology prior to the publication of this ELAA it was determined that the thresholds set out within the PPG should be applied. Therefore all sites which fall below the following will not be included within the assessments:
 - Sites for employment/economic development of 0.25 hectares (or 500m² of floor space).

3.10 Sites below the thresholds which benefit from extant planning permission will be included within a schedule of 'Small site permissions and completions' which will be published annually alongside the ELAA.

How can sites/broad locations be identified?

- 3.11 The PPG provides guidance on how sites should be identified for inclusion within the land availability assessments. This makes clear that plan makers should not rely solely on sites which they have been informed about but also actively identify sites through a desktop review process. The PPG notes that sites which have particular policy constraints should be included in the assessment but such constraints must be clearly set out, including where they restrict development. An important part of the desktop review is to test again the appropriateness of previously defined constraints rather than accept them.
- 3.12 The Council has undertaken a desktop review for site identification which has focussed in and around all settlements within the District including Burntwood and Lichfield and other villages with development envelopes defined by the Local Plan. This enables the desktop survey to be proportionate and make affective use of resources. The sources of data for the land availability assessments are covered in further detail below.

What types of sites and sources of data should be used?

- 3.13 The PPG provides guidance on the sources of data which can be used to identify potential sites through the assessment. As noted above a desktop review has taken place as part of this process. The sources of data outlined within the PPG includes; existing allocations; sites with extant planning permissions or which are under construction with the benefit of planning permission; sites where planning applications have been refused or withdrawn; land owned by the local authority; surplus public sector land; vacant and derelict land and/or buildings; additional opportunities in established uses; sites in rural locations; large scale redevelopment of existing areas; sites in and adjoin rural settlements and rural exception sites; potential urban extensions and new settlements.
- 3.14 The data is collected from a wide range of sources, including local authority planning application records, local and neighbourhood plans, other information held by the authority including that collected through the 'call for sites' (see below), engagement with other public sector bodies, ordinance survey mapping and data and the desktop analysis.

Can plan makers issue a call for sites and broad locations for development?

- 3.15 Lichfield District Council currently maintains an ongoing <u>call for sites</u> process which is an open process which allows sites to be submitted to the authority throughout the year. New submissions are assessed and included within the land availability assessments in accordance with the base date of that assessment as set out at paragraphs 2.5 to 2.7.
- 3.16 More recently the Council undertook a promotion of the Call for Sites process between October and November 2018. This resulted in a number of further submissions and updated submissions. Those sites submitted during that promotion have been included within the published 'Call for Sites Schedule 2018'. Those sites within that schedule and any site submitted through the call for sites process will be assessed through the land availability assessments where appropriate. As part of this promotion all owners/agents of sites

previously submitted and advised that if sites were not resubmitted through the process it may be that sites are considered no longer to be available.

What can be included in the site and broad location survey?

- 3.17 The sites included within the ELAA are assessed against national policies and designations to establish which have a reasonable potential for development and should be included in the site survey.
- 3.18 Sites have been assessed in greater detail to; ratify inconsistent information which may have been gathered through the call for sites and desktop assessment; get an up to date view on development progress (where sites have planning permission); obtain a better understanding of the scale and type of development which may be appropriate; gain a more detailed understanding of deliverability, any barriers and how they can be overcome; and to identify further sites with potential for development which were not identified through other data sources or the call for sites.

How detailed does the initial survey need to be?

3.19 The PPG makes clear that site surveys should be proportionate to the detail required for a robust appraisal. The site survey approach and overall land availability assessment methodology is considered to be robust and proportionate. The methodology has been considered by the SHLAA panel and each edition of the ELAA will be considered by the panel prior to its publication.

What information should be recorded during the survey?

- 3.20 The following characteristics are recorded for each site as part of the assessment:
 - Site size, boundaries and location;
 - Current land use and character;
 - Land use and character of the surrounding area;
 - Physical constraints which might include poor access, steep slopes, potential for flooding, natural features of significance, noise from surrounding land use, location of buildings or pylons and contamination;
 - Potential environmental constraints;
 - Proximity to services and other infrastructure, such as public transport;
 - Development progress for example ground works completed, number of homes started/completed;
 - Consistency with the development plan's policies (it should be noted that stage 2 of the PPG requires current planning policy when assessing suitability hence this is recorded under site characteristics at stage 1); and
 - Initial assessment of whether the site is suitable for a particular type of development or as part of a mixed-use development.

Stage 2: Site/broad location assessment How can the development potential be calculated?

3.21 Site assessments are undertaken in accordance with the guidance contained at stage 2 of the PPG. There are a number of locally distinctive criteria which are incorporated into the

- assessment when determining the development potential of a particular site. These being the split of uses on site and floor space to be delivered.
- 3.22 In terms of the development potential of a site for employment development (including an estimation of floor space), the likely breakdown of uses within a site and the potential number of jobs created the following assumptions will be applied:
 - Sites with planning permission will use the permitted floor space and estimated job creation where this has been provided;
 - Where the information submitted alongside a site includes a layout, additional information in terms of floor space and jobs creation this will be assessed and considered where appropriate; and
 - Where no such information is available then the assumptions detailed at <u>Appendix B</u> will be used. These assumptions will be used to calculate the split of employment uses, floor space per hectare and job creation.
- 3.23 Where possible, known constraints will be taken into account when estimating the possible yield for a site. It is important to recognise that yields may also be affected by issues not evident at the time a site assessment is undertaken. Aspects such as the incorporation of landscape features for example trees and hedges may also affect yields and layouts. The potential yield for a site derived through this assessment therefore have the potential to change for a site throughout the planning process.

What factors can be considered when assessing the suitability of sites for development?

- 3.24 The PPG provides further guidance in relation to assessing the suitability of sites/broad locations for development within the land availability assessments. A site or broad location can be considered suitable if it would provide an appropriate location for development when considered against relevant constraints and their potential to be mitigated. The following paragraphs set out the approach to assessing suitability through the land availability assessments. The PPG states that when considering constraints the information collected as part of the initial site survey, as well as other relevant information, such as those below should be considered:
 - National policy;
 - Appropriateness and likely market attractiveness for the type of development proposed;
 - Contribution to regeneration priority areas;
 - Potential impacts including the effect upon landscapes including landscape features, nature and heritage conservation.
- 3.25 The assessment of suitability will note the development plan, emerging planning policy and national policy. A site should be assessed as suitable if it offers a suitable location for the specific development type. In the context of Lichfield District the adopted <u>Local Plan Strategy</u> sets the spatial strategy for the district in respect of housing and economic growth.
- 3.26 Therefore where an employment site is within or adjacent to an identified employment area this will be considered to be suitable in terms of its potential adherence to the spatial strategy. Where an emerging development plan document is relevant this will also be taken into account when assessing suitability. Indeed it is possible that an emerging plan could

- contradict adopted policy, where this is the case this will be recorded and considered within the site assessment.
- 3.27 Site assessments will be taken on an individual basis and other factors could demonstrate that a site is considered to not offer a suitable location for development irrespective of a perceived alignment with the spatial strategy.
- 3.28 The assessment of a site will have reference to the relevant, up-to-date, local and national planning policy. Where any such policy indicates a presumption against development this will be recorded within the site assessment. Where such constraints apply this will not mean that a site is removed from the assessment, rather that the constraints are recorded and it be noted that existing policies would need to change through the plan-making process in order for such constraints to be overcome. The land availability assessments take a 'policy off' approach as such were current or emerging planning policies indicate a presumption against development this will be recorded within the site assessment but may not be taken account of in the assessment of suitability. For example where a site lies within the green belt national and local planning policy provide a presumption against development. This will be recorded within the site assessment, however the suitability will be assessed without regard to this constraint.

To be clear the land availability assessment take a 'policy off' approach, as such although a site may be assessed as deliverable/available within this assessment this does not, and should not be considered as suggesting the site would be allocated or achieve planning permission as policy constraints are not considered as part of the assessments.

- 3.29 <u>Physical problems or limitations:</u> The PPG requires site assessments to consider physical problems or limitations as part of a sites potential suitability. Each site will be assessed in terms of access and infrastructure, ground conditions, flood risk, hazardous risks, pollution or contamination. Where these are assessed as so significant as to affect a site coming forward then the site will be considered unsuitable. The following sources will be used to assist with the assessment:
 - When assessing flood risk the latest information from the <u>Environment Agency's</u> flood maps for planning and the councils <u>Strategic Flood Risk Assessment</u> will be used. Where sites include an area of flood risk, a flood risk assessment may be required. Where a site fell within flood risk zones 2 or 3 then this element was considered unsuitable and density will be calculated on the remaining area of the site;
 - With regards to contaminated land information from the Council's Environmental Health Team will be used to identify any significant issues. A 50m buffer is applied to landfill sites and where site assessments are within this buffer it will be recorded.
 - Site assessments will record information on coal subsidence areas, mineral safeguarding areas and pipelines where appropriate.
 - Available information has been used with regards to access and highways issues, additionally the highways authorities are part of the panel and consulted upon the assessment each year. In some cases, particularly with larger scale sites, there could be significant transportation issues that require more detailed assessment.

- 3.30 Other physical problems will be identified on a site by site basis where appropriate and recorded within the site assessment, this could include landform features that could have implications for capacity or suitability. It is difficult to make an assumption with a desk-based exercise as to how such physical constraints can be overcome and in some case further more detailed information and assessment could be required.
- 3.31 <u>Potential Impacts:</u> The suitability of the site also should consider potential impacts including effects upon the landscape, landscape features, nature and heritage. Site assessments recorded the following features where applicable; Conservation Areas, Listed Buildings, Sites of Special Scientific Interest (SSSI), Tree Preservation Orders (TPO), Ancient Woodland, Agricultural Land Classification, Sites of Biological Interest (SBI), Special Areas of Conservation (SAC).
- 3.32 Further issues relevant to the principal of development or capacity include the presence of statutory and non-statutory biodiversity sites, protected species, Biodiversity Action Plan (BAP) habitats and species, the need to provide green infrastructure, the impact of the development of the site on local landscape character and whether the site falls within landscape areas such as the Forest of Mercia, Central Rivers or National Forest. Whilst the presence of any of these may not necessarily prevent the development of a site, they may affect the development capacity of a site through, for example, a need to provide a buffer next to a protected feature, the need to provide mitigation for protected species, the provision of green infrastructure or landscape enhancements or contributions to biodiversity objectives.
- 3.33 Sites which fall within the zones of influence of the SACs (River Mease SAC and Cannock Chase SAC) will be recorded and will be expected to mitigate for damage that development would have on the SAC in those areas.
- 3.34 Sites which fall within landscape initiative areas such as the National Forest, Forest of Mercia and Central Rivers will be recorded. Sites within these areas would be expected to contribute to the delivery of the initiatives objectives.
- 3.35 Site assessments will record where sites are within 1km of protected sites such as SSSI, SBI or SAC. Potential protected species on sites will also be identified and recorded. Should it be felt these would impact on the suitability of the sites these have been noted. It is likely that further survey work will be required to identify more precisely the impact the presence of these areas and species would have on suitability of the sites.

What factors can be considered when assessing availability?

- 3.36 The PPG provides guidance on how the availability of a site should be considered through the land availability assessment. A site can be considered available when on the best information available to the authority (confirmed by the call for sites and information from land owners) there is confidence that there are no legal or ownership problems which could prevent the site from coming forward. Where a potential problem is identified then this will be recorded within the site assessment along with consideration as to how and when such a problem could be realistically be overcome.
- 3.37 The assessment of availability has been informed by the landowner/developer/agent of sites through the call for sites and other evidence base such as the urban capacity assessment where possible. Where landowners/developer/agents have indicated when a site could be

developed this has been recorded within the site assessment. Where site has planning permission it will be assumed that the development will commence within the timescales of the planning permission unless clear evidence is provided which suggests otherwise.

What factors should be considered when assessing achievability including whether development is viable?

- 3.38 A site will be considered achievable for development where there is a reasonable prospect of the particular type of development being developed on the site at a particular point in time. This is a judgement about the economic viability of the site and the capacity of the developer to complete and let/sell the development. If a development does not release a viable return on investment then it is unlikely it will be brought forward. Viability can be affected by various factors including market, cost and delivery factors.
- 3.39 The district council has and will update viability evidence to support the progression of the local plan and the community infrastructure levy (CIL). This evidence will inform the assessment of achievability for a site within the land availability assessment. Given the large number of sites within the ELAA the viability of individual sites will not be tested. The current viability evidence available to the council indicates that in general terms development for employment and residential development within the district is viable.
- 3.40 Where additional evidence with regards to viability and achievability is available this will be recoded within the site assessment and used to assist in the assessment of achievability.
- 3.41 It is then necessary to categorise the sites according to their assessment in order to set out a clear picture of potential supply. There is no set method for this within the NPPF or PPG in respect of employment land and therefore the Council has determined to use two locally determined categories. The NPPF provides clear categories for housing sites but does not provide such detail for employment sites. The categories which will be used within the ELAA are 'Available' and 'Not Available'.
- 3.42 By applying this distinction a clear picture of the type and quantity of land which could be 'available' for employment land in the short to medium term will be provided. This category is broadly equivalent to both the 'deliverable' and 'developable' categories used within the SHLAA. Land identified as 'Not Available' may be appropriate to meet longer term needs, or if the identified constraints could be overcome could potentially serve to meet needs in the medium to longer term.

Stage 3: Assessment review

Please note that the following two stages corresponds to stages 4 and 5 of the PPG methodology. Stage 3 of the PPG relates to the windfall assessment stage which is not used within this ELAA.

How should the assessment be reviewed?

3.43 Following the completion of the site assessment the findings will be presented to illustrate the development potential of the sites considered through the land availability assessments (see section 4 of this document).

3.44 The outcome of the land availability assessment illustrates the level of available land bearing in mind the policy off approach of the assessment. The assessment of a site as available does not and should not be considered as suggesting the site would be allocated or achieve planning permission.

What happens if the trajectory indicates there are insufficient sites/broad locations to meet need?

- 3.45 Should the assessment review conclude that there is insufficient sites to meet development needs then plan the PPG suggests the assessment should be revisited with consideration of some of the assessments assumptions on development potential including physical; and policy constraints. As set out at section 4 of this document it is concluded that there are sufficient sites to meet the identified need including those sites which have been delivered during the plan period.
- 3.46 The preparation and publication of the ELAA enables a clear base for the monitoring of employment land provision against the requirements set within the Local Plan. The ELAA will be a 'living' document and will be continually updated and published annually. Additional sites (or any changes to sites) will be added to the Council's database on submission. Where such information means the inclusion of a new site or amendments to existing site assessments this will be contained within subsequent publications of the document.
- 3.47 The ELAA will be updated and published annually. Previous editions of the ELAA will remain available so that progress of the supply and sites can be viewed across editions of the document.

Stage 4: Final evidence base

- 3.55 The core outputs of the assessment are presented in the section 4 of this document.
- 3.56 The preparation and publication of the ELAA enables a clear base for the monitoring of housing land provision against the requirements set within the Local Plan. The SELAA will be a 'living' document and will be continually updated and published annually. Additional sites (or any changes to sites) will be added to the Council's database on submission. Where such information means the inclusion of a new site or amendments to existing site assessments this will be contained within subsequent publications of the document.
- 3.57 The ELAA will be updated and published annually. Previous editions of the SHLAA will remain available so that progress of the supply and sites can be viewed across editions of the document.

4. Assessment review and final evidence base: conclusions

4.1 In total 72 sites have been identified and assessed through the ELAA process. Table 4.1 summarises the conclusions of the assessment and details the employment land supply position in Lichfield District at 1 April 2019. Individual site assessments are set out at Appendix C. The small sites and completions schedule published alongside this ELAA details those sites which have been completed between 2008 and 2019 and these completions are also summarised below. Table 4.1 illustrates the supply of 'available' sites including those currently under construction, with the benefit of planning permission and those currently outside of the planning process. For completeness the supply of sites assessed as 'Not Available' is included.

Table 4.1: Employment land availability assessment summary of assessment

Completions 2018-2019	Use classes	Total area in hectares (net figure in brackets)	Total floor space in m ² (net figure in brackets)
Completions 2018-2019	Total	13.1 (13.1)	23,879 (23,879)
(Small sites and	B1/B2/B8	12.98 (12.98)	23,459 (23,459)
completions schedule	B1a (offices)	0.12 (0.12)	420 (420)
2019)	(
Completions 2008-2019	Use classes	Total area in hectares (net)	Total floor space in m ² (net)
Completions 2008-2019	Total	63.26 (43.99)	182,077 (124,043)
Small sites and	B1/B2/B8	61.27 (42.0)	166,765 (109,431)
completions schedule	B1a (offices)	1.98 (1.98)	14,612 (14,312)
2019)			
Available supply (2019+)	Use classes	Total area in hectares (net)	Total floor space in m ² (net)
Sites currently under	Total	15.18	50,229
construction (Appendix	B1/B2/B8	15.18	50,229
C)	B1a (offices)	-	-
Sites with planning	Total	41.05	149,057
permission (Appendix C)	B1/B2/B8	41.05	149,057
	B1a (offices)	-	-
Available sites (Appendix	Total	40.16	128,658
C)	B1/B2/B8	40.16	128,658
	B1a (offices)	-	-
Total 'available' supply	Total	96.39	327,944
	B1/B2/B8	96.39	327,944
	B1a (offices)	-	-
Not available supply	Use classes	Total area in hectares (net)	Total floor space in m ² (net)
Sites assessed as not available (Appendix C)	Total	252.58	887,415

- 4.2 Table 4.1 demonstrates that there is currently 96 hectares of 'Available' employment land within Lichfield District. The ELAA 2019 identifies that there is currently a sufficient supply of available employment land to meet the requirements set within the Local Plan Strategy.
- 4.3 There has also been a net increase in employment floor space of approximately 44 hectares of employment development between 2008 and 2019 which is approximately 56% of the 79.1 hectares required by the current local plan. Trends indicate that a majority of these

- developments have been for B2 and B8 uses with a much lower level of developments specifically for offices taking place.
- 4.4 There is a mixture of available sites in terms of size, location and the potential employment uses. This supply consists of a range of sites with most being brownfield opportunities located within the existing employment areas. The supply should be kept under review to ensure a continued availability of sites to meet identified targets. If a shortfall in supply is identified in the future then additional sites may need to be identified and brought forward where they are required and appropriate.

Appendix A: LAA Panel

- A.1 The <u>PPG</u> advocates that land availability assessments should be prepared and reviewed regularly working with other local planning authorities in the relevant HMA or FEA. It also recommends that the following should be involved from the earliest stages of plan preparation, which includes the evidence base in relation to land availability assessments (ID: 3-008-20140306): Developers and those with land interests; land promoters; local property agents; local communities; partner organisations; local enterprise partnerships; businesses and business representative organisations; parish and town councils including those preparing neighbourhood plans.
- A.2 Cannock Chase and Lichfield District Councils determined to set up a joint land availability assessment panel which built upon the success of earlier panels which had been set up by the councils individually. The panel are consulted upon the draft methodology and will be consulted upon each annual edition of the assessments. Its remit being to consider the methodology and detailed approach to site assessment as set out at section 4 of this statement.
- A.3 The panel comprises of the following:
 - Representatives from Lichfield District and Cannock Chase District Councils;
 - Representatives from a parish council perspective Cannock Wood Parish Council;
 - Representatives from the development community including St Modwen,
 Persimmon Homes, Barratt and David Wilson Homes and Bromford Housing Group;
 - Representatives from the land promotion sector including First City and Richborough Estates;
 - Representatives from planning consultants active in the area including CT Planning, Pegasus Group and RPS;
 - Representatives from the statutory consultees (Natural England, Historic England and the Environment Agency); and
 - Representatives from other local planning authorities including South Staffordshire District Council, Tamworth Borough Council and Stafford Borough Council.
- A.4 The Panel members take part in the process subject to the panel's terms of reference. The specific terms which the panel operate have been agreed by the panel and defined as:
 - To assist in the production of robust land availability assessments for the council by helping to achieve agreement on the assessment's methodology;
 - To share information and intelligence on market conditions and viability in relation to housing and employment developments;
 - To consider and give advice on the findings of the assessments and to help come
 to a view on suitability, deliverability and developability of sites including the
 consideration of site constraints;
 - To act as an independent body that is representative of key stakeholders/sectors for the purpose of the preparation of the assessments; and
 - To undertake any other tasks agreed with the panel for the purpose of preparing the land availability assessments.

Appendix B: Site assumptions

- B.1 The following assumptions are used when calculating the split of uses, floor space and job density for sites assessed within the ELAA. These assumptions will be used where such information is not available for a site.
- B.2 There are three main elements where assumptions may be made in a site assessment. These and the sources of evidence used are illustrated below. Please note that the job density assumptions within the employment land review 2012 were based upon the employment density guide (2nd Edition) 2010 which has now been superseded. The ELAA will seek to utilise the latest available data.

Table B1: Sources of evidence for assumptions

Assumption	Source of evidence
Split of uses on site	<u>Lichfield District Council Employment Land Review 2012</u> (Page 95)
Total floor space	
Job density	Employment density guide (3 rd edition) November 2015: Homes and
	<u>communities agency</u>

B.3 <u>Split of land uses:</u> Table B2 sets out the assumptions used when determining the split of employment uses on a site. Such assumptions shall be used where an indicative split of land uses is not provided.

Table B2: Split of land uses

Use class(s)		Split of land uses			
	B1	B2	B8		
B1a	100%	0%	0%		
B1	100%	0%	0%		
B1/B2	50%	50%	0%		
B1/B8	20%	0%	80%		
B1/B2/B8	33%	33%	33%		
B1/B2/B8s	10%	45%	45%		
B2	0%	100%	0%		
B2/B8	0%	50%	50%		
B8	0%	0%	100%		

B.4 <u>Total floor space:</u> Table B3 provides the plot ratio assumptions used to determine the likely floors pace to be provided where no such information has been provided.

Table B3: Plot ratio assumptions

Use class(s)	Average plot ratio (m² per hectare)
B1	3,250
B1c/B2	3,500
B8	4,000

B.5 <u>Employment density:</u> Table B4 provides the assumptions used to calculate the number of jobs that could be created through the development of a site. Job density is the number of

jobs per square metre of development. The assumptions are used where no estimation of job creation has been provided.

Table B4: Job density

Use class	Sub-category	Sub-sector	Density (jobs per m²)	Notes	LDC assumption ¹ (jobs per m ²)
B1a	General offices	Cooperate	13	NIA	12
(Offices)		Professional	12	NIA	
		services			
		Public sector	12	NIA	
		TMT	11	NIA	
		Finance &	10	NIA	
		insurance			
	Call centres		8	NIA	
B1b	R&D space		40-60	NIA lower densities will be achieved in units with higher provision of shared or communal spaces	40
B1c	Light industrial		47	NIA	
B2	Industrial and ma	nufacturing	36	GIA	
B8	Storage & distribution	National distribution centre	95	GEA	80
	Regional distribution centre	77	GEA		
		'Final mile' distribution centre	70	GEA	
Mixed B use class(s)	Small business workspace	Incubator	30-60	B1a, B1b – density will relate to balance between spaces as the share of B1a increases so will employment densities	N/A
	Marker spaces	15-40	B1c, B2, B8 – differences between 'planned space' density and utilisation due to membership model,	N/A	
		Studio	20-40	B1c, B8	N/A
	Co-working	10-15	B1a – difference between 'planned space' density and utilisation due to membership model	N/A	
		Managed workspace	12-47	B1a, B1b, B1c	N/A

 $^{^{\}rm 1}$ Used where detail of use class sub category is not provides or estimated.

Use class	Sub-category	Sub-sector	Density (jobs per m²)	Notes	LDC assumption ¹ (jobs per m ²)
B8/Sui	Data centres	Wholesalde	200-950		N/A
generis		Wholesale dark site	440-1,400		
		Co-location facility	10-540		

Appendix C: Site assessments

C.1 Table C1 sets out the sites which currently benefit form planning permission or are under construction. Following this table the individual site assessments of all sites are set out in numerical order.

Table C1: Sites with planning permission

ELA A ID	Site name	Status	Planning application reference	Site area (Hectares)	Floor space (m ²)	Propose use classes	ELAA category	Map reference
5	Liberty Park, Burton Old Road	Under constructio n	18/00645/FULM	13.68	38,371	B1/B2/B8	Available	Мар 3
7	Former Lucas site, Wood End Lane, Fradley	Planning permission full	17/00276/FULM & 17/01277/REMM	5.2	21,367	B1/B8	Available	Map 2
8	Wellington Crescent, Fradley	Planning permission full	18/00082/FULM	4.1	15,986	B2	Available	Map 2
12	Fradley Park, north of Wood End Lane	Planning permission full	10/01403/FULM	4.2	9290	B8	Available	Map 2
13	Fradley Park, Halifax Close	Planning permission full	18/01594/FULM & 10/01403/REMM	10.9	44,585	B8	Available	Map 2
23	Land at Lichfield South, Birmingha m Road	Planning permission full	17/01277/REMM & 17/01787/REMM	4.79	11,500	B1/B2	Available	Map 13
27	Land off Cannel Road, Burntwood Business Park	Planning permission full	16/00821/FULM	0.82	4646	B2/B8	Available	Мар 1
38	Land at Easthill, Fradley	Planning permission full	17/00059/FULM	8.4	32,894	B8	Available	Map 2
53	North of Trent Valley Trading Estate, Station Road, Rugeley	Under constructio n	18/00893/FULM	0.5	5147	B2	Available	Map 16
54	Mile Oak Farm, Plantation Lane, Mile Oak	Planning permission outline	17/00806/OUTM	0.48	1100	B1a/B1c/B8	Available	Мар 8
55	Land east of Birmingha	Planning permission outline	17/00977/OUTME I	0.47	1937	B1/A1 /A3/D1/D2	Available	Map 5

ELA A ID	Site name	Status	Planning application reference	Site area (Hectares)	Floor space (m²)	Propose use classes	ELAA category	Map reference
	m Road, Lichfield							
56	Bromley Hayes Garden Centre, Shaw Lane	Planning permission full	18/00815/COU	0.38	380	B1c/B8	Available	Map 17
57	Common Barn Farm, Tamworth Road, Whittington Heath	Planning permission full	18/00694/FUL	0.81	225	B1	Available	Map 18
58	Roxanne UK, Wood End Lane, Fradley	Under constructio n	18/00262/FULM	0.5	5022	B1/B8	Available	Map 2
59	Former Naturana, Eastern Avenue, Lichfield	Under constructio n	18/01302/FULM	0.5	1689	B8	Available	Map 3
60	Hanger 11 to 13, Common Lane, Fradley	Planning permission full	18/00748/FULM	0.5	5147	B1/B8	Available	Map 2

ELAA ID: 1	Location: Land north of Plant Lane, Burntwood Business Park		Settlement: Burntwood	Ward: Chase Terrace	
SHLAA ID: n/a	Planning reference: n/a	Source: Allocated	Potential use classes: B1/B2/B8		
Site area (Ha): 1.7	Floor space (m²): 6047	FTE jobs (estimate): 133	ELAA map reference (A	Appendix D): Map 1	
Suitable? Yes	Suitability notes: Within Bur adopted Local Plan Strategy. for allocation within local pla land. Site is within 1km of SS subsidence. Within Cannock Adjacent to residential and e	Within allocated employ in allocations document. SI. Within Forest of Mero Chase SAC zone of influe	ment area. Within emplo Brownfield site. Possibili ia area. Within area with	oyment area proposed ty of contaminated possibility of coal	
Available? Yes	Availability notes: Site is currently available within allocated employment area. Within employment area proposed for allocation within local plan allocations document. Site has been promoted by landowner and/or agent for employment uses.				
Achievable? Yes	Achievability notes: No known constraints to achievability.				
ELAA category: A	vailable				

ELAA ID: 2	Location: Davidson Road (City Wharf), Lichfield		Settlement: Lichfield	Ward: St Johns	
SHLAA ID: n/a	Planning reference: n/a	Source: Desktop assessment	Potential use classes: n/a		
Site area (Ha): 0.4	Floor space (m²): 1334	FTE jobs (estimate): -	ELAA map reference (Appendix D): Map 4		
Suitable? Yes	Suitability notes: Within Lichfield which is identified as a key sustainable settlement within the adopted Local Plan Strategy. Within allocated employment area. Not within employment area proposed for allocation within local plan allocations document. Brownfield site. Possibility of				

ELAA ID: 2	Location: Davidson Road (City Wharf), Lichfield	Settlement: Lichfield	Ward: St Johns				
		contaminated land. Site is within 1km of SSSI. Within Cannock Chase SAC zone of influence. Within ichfield neighbourhood area. Adjacent to residential and employment uses.					
Available? No	Availability notes: Site recently redeveloped for reside completions schedule.	Availability notes: Site recently redeveloped for residential use. See housing small sites and completions schedule.					
Achievable? Achievability notes: Site recently redeveloped for residential use. See housing small sites and completions schedule.							
ELAA category:	Not available						

ELAA ID: 3	Location: Former Revelan, Eastern Avenue, Lichfield		Settlement: Lichfield	Ward: Curborough
SHLAA ID: 33	Planning reference: n/a	Source: Desktop assessment	Potential use classes: n/a	
Site area (Ha): 3.1	Floor space (m ²): 12,080	FTE jobs (estimate): -	ELAA map reference (Appendix D): Map 6	
Suitable? Yes	Suitability notes: Within Lichfield which is identified as a key sustainable settlement within the adopted Local Plan Strategy. Within allocated employment area. Not within employment area proposed for allocation within local plan allocations document. Brownfield site. Possibility of contaminated land. Within Cannock Chase SAC zone of influence. Within Lichfield neighbourhood area. Adjacent to residential and employment uses.			
Available? No	Availability notes: Site recently redeveloped for residential use. See housing small sites and completions schedule.			
Achievable? No	Achievability notes: Site recently redeveloped for residential use. See housing small sites and completions schedule.			
ELAA category: N	Not available			

ELAA ID: 4	Location: Land north of Britannia Park, Lichfield		Settlement: Lichfield	Ward: Boley Park	
SHLAA ID: n/a	Planning reference: n/a	Source: Allocated	Potential use classes:	31/B2/B8	
Site area (Ha): 1.17	Floor space (m²): 4193	FTE jobs (estimate): 90	ELAA map reference (A	Appendix D): Map 3	
Suitable? Yes	adopted Local Plan Strategy, for allocation within local pla grade 2. Within Cannock Cha	Suitability notes: Within Lichfield which is identified as a key sustainable settlement within the adopted Local Plan Strategy. Within allocated employment area. Within employment area proposed for allocation within local plan allocations document. Greenfield site. Agricultural land classification grade 2. Within Cannock Chase SAC zone of influence. Protected trees adjacent to site. Within Lichfield neighbourhood area. Adjacent to employment uses.			
Available? Yes	Availability notes: Site is currently available within allocated employment area. Within employment area proposed for allocation within local plan allocations document. Site has been promoted by landowner and/or agent for employment uses.				
Achievable? Yes	Achievability notes: No known constraints to achievability.				
ELAA category: Available					

ELAA ID: 5	Location: Former Lucas site, Wood End Lane, Fradley	Settlement: Fradley	Ward: Boley Park		
Site under constru	Site under construction (see table C1).				
ELAA category: Available					

ELAA ID: 6	Location: Land at Rugeley Po	Location: Land at Rugeley Power Station		Ward: Armitage with Handsacre	
SHLAA ID: n/a	Planning reference: n/a	Source: Allocated	Potential use classes: B1/B2/B8		
Site area (Ha): 3.3	Floor space (m²): 11,777	FTE jobs (estimate): -	ELAA map reference (A	Appendix D): Map 10	
Suitable? Yes	Suitability notes: Site is within the East of Rugeley Strategic Development Allocation. Adjacent large cross boundary site proposed for allocation within the local plan allocations document. Within allocated employment area. Within employment area proposed for allocation within local plan allocations document. Site is adjacent to urban area of Rugeley (within Cannock Chase District). Part of Rugeley Power Station site which has ceased power generation Within Cannock Chase SAC zone of influence. Contaminated land. Protected trees adjacent to site. Within Armitage with Handsacre neighbourhood area.				
Available? No	Availability notes: Power station has closed and ceased power generation. Site is known to be available for redevelopment. Power station site is proposed for allocation within the local plan allocations document. Timescales and level of demolition/remediation prior to redevelopment currently unknown. Latest information from land owner suggests site to be redeveloped for primarily residential purposes and therefore unlikely to be available for employment uses at this stage.				
Achievable? Yes	Achievability notes: Landowner indicates that redevelopment of site for range of uses is considered to be viable.				
ELAA category: N	1 11 11 11 1				

ELAA ID: 7	Location: Land west of Burton Old Road, Lichfield (Streethay)	Settlement: Fradley	Ward: Alrewas & Fradley		
Site with full planning permission (see table C1).					
ELAA category: A	ELAA category: Available				

ELAA ID: 8	Location: Wellington Crescent, Fradley	Settlement: Fradley	Ward: Alrewas & Fradley	
Site with full plan	Site with full planning permission (see table C1).			
ELAA category: Available				

ELAA ID: 9	Location: Land at Wellington Crescent, Fradley (2)		Settlement: Fradley	Ward: Alrewas & Fradley
SHLAA ID: n/a	Planning reference: n/a	Source: Allocated	Potential use classes:	31/B2/B8
Site area (Ha): 0.6	Floor space (m ²): 2150	FTE jobs (estimate): 75	ELAA map reference (A	Appendix D): Map 2
Suitable? Yes	Suitability notes: Within Fradley Park which is an allocated employment area adjacent to the village of Fradley which is identified as a key sustainable settlement within the adopted Local Plan Strategy. Within allocated employment area. Within employment area proposed for allocation within local plan allocations document. Brownfield site. Agricultural land classification grade 3. Possibility of contaminated land. Within Cannock Chase SAC zone of influence. Protected trees adjacent to site. Within Fradley neighbourhood area. Adjacent to employment uses.			
Available? Yes	Availability notes: Site is currently available within allocated employment area. Within employment area proposed for allocation within local plan allocations document. Site has been promoted by landowner and/or agent for employment uses.			
Achievable? Yes	Achievability notes: No known constraints to achievability.			
ELAA category: A	vailable			

ELAA ID: 10	Location: Land at Wellington Crescent, Fradley (3)		Settlement: Fradley	Ward: Alrewas & Fradley	
SHLAA ID: n/a	Planning reference: n/a	Planning reference: n/a Source: Allocated Potential use classes: B1/B2/B8		B1/B2/B8	
Site area (Ha): 0.4	Floor space (m²): 1397	FTE jobs (estimate): -	ELAA map reference (Appendix D): Map 2		
Suitable? Yes	of Fradley which is identified Within employment area pro site. Agricultural land classifi	Suitability notes: Within Fradley Park which is an allocated employment area adjacent to the village of Fradley which is identified as a key sustainable settlement within the adopted Local Plan Strategy. Within employment area proposed for allocation within local plan allocations document. Brownfield site. Agricultural land classification grade 3. Possibility of contaminated land. Within Cannock Chase SAC zone of influence. BAS within 1km of site. Within Fradley neighbourhood area.			
Available? No	Availability notes: Site is currently available within allocated employment area. Land owner has suggests site likely to pursue change of use for site to provide additional car parking. Likely therefore site is not available for employment use.				
Achievable?	Achievability notes: No known constraints to achievability.				
ELAA category:	Not available				

ELAA ID: 11	Location: Land at Wellington Crescent, Fradley (4)		Settlement: Fradley	Ward: Alrewas & Fradley
SHLAA ID: n/a	Planning reference: n/a	Source: Allocated	Potential use classes:	B1/B2/B8
Site area (Ha): 0.3	Floor space (m²): 1075	FTE jobs (estimate): -	ELAA map reference (Appendix D): Map 2	
Suitable? Yes	Suitability notes: Within Fradley Park which is an allocated employment area adjacent to the village of Fradley which is identified as a key sustainable settlement within the adopted Local Plan Strategy. Within employment area proposed for allocation within local plan allocations document. Brownfield site. Agricultural land classification grade 3. Possibility of contaminated land. Within Cannock Chase SAC zone of influence. BAS within 1km of site. Within Fradley neighbourhood area.			
Available? No	Availability notes: Site is currently available within allocated employment area. Land owner has suggests site is likely to be required to access wider part of the employment area.			
Achievable?	Achievability notes: No known constraints to achievability.			
ELAA category:	Not available			

ELAA ID: 12	Location: Fradley Park, north of Wood End Lane	Settlement: Fradley	Ward: Alrewas & Fradley		
Site with full plan	Site with full planning permission (see table C1).				
ELAA category: A	ELAA category: Available				

ELAA ID: 13	Location: Fradley Park, Halifax Close	Settlement: Fradley	Ward: Alrewas & Fradley	
Site with full plan	Site with full planning permission (see table C1).			
ELAA category: A	vailable			

ELAA ID: 14	Location: Fradley Park, Halifax Avenue		Settlement: Fradley	Ward: Alrewas & Fradley
SHLAA ID: 140	Planning reference: n/a	Source: Allocated	Potential use classes: B1/B2/B8	
Site area (Ha): 16.6	Floor space (m ²): 56,206	FTE jobs (estimate): -	ELAA map reference (Appendix D): Map 2	
Suitable? Yes	Suitability notes: Within Fradley Park which is an allocated employment area adjacent to the village of Fradley which is identified as a key sustainable settlement within the adopted Local Plan Strategy. Within Fradley Strategic Development Allocation. Brownfield site. Agricultural land classification grade 3. Possibility of contaminated land. Within Cannock Chase SAC zone of influence. BAS within 1km of site. Within Fradley neighbourhood area.			

ELAA ID: 14	Location: Fradley Park, Halifax Avenue	Settlement: Fradley	Ward: Alrewas & Fradley
Available? No	Availability notes: Site is part of the Fradley Strategic residential development within the Local Plan Strategic for site has been submitted.	•	
Achievable?	Achievability notes: No known constraints to achievability. Site is not available for residential		
No	development.		
ELAA category:	Not available		

ELAA ID: 15	Location: Land south of Aud Lane	ction Centre, Wood End	Settlement: Fradley	Ward: Alrewas & Fradley
SHLAA ID: n/a	Planning reference: n/a	Source: Allocated	Potential use classes:	B1/B2/B8
Site area (Ha): 3.8	Floor space (m²): 13,545	FTE jobs (estimate): 288	ELAA map reference (A	Appendix D): Map 2
Suitable? Yes	Suitability notes: Within Fradley Park which is an allocated employment area adjacent to the village of Fradley which is identified as a key sustainable settlement within the adopted Local Plan Strategy. Within employment area proposed for allocation within local plan allocations document. Brownfield site. Agricultural land classification grade 3. Possibility of contaminated land. Within Cannock Chase SAC zone of influence. BAS within 1km of site. Within Fradley neighbourhood area.			ted Local Plan Strategy. document. Brownfield Within Cannock Chase
Available? Yes	Availability notes: Site is cu suggests site is likely to be re		• •	
Achievable? Yes	Achievability notes: No kno	wn constraints to achieva	ability.	
ELAA category: /	Available			

ELAA ID: 16	Location: Former GKN site, 1 Lichfield	Frent Valley Road,	Settlement: Lichfield	Ward: Boley Park
SHLAA ID: 247	Planning reference: n/a	Source: Allocated	Potential use classes: E	31/B2/B8
Site area (Ha): 2.4	Floor space (m ²): 8600	FTE jobs (estimate): 183	ELAA map reference (A	Appendix D): Map 3
Suitable? Yes	Suitability notes: Within Lichfield which is identified as a key sustainable settlement within the adopted Local Plan Strategy. Currently within allocated employment area. Site is proposed to be removed from the employment area within local plan allocations document. Brownfield site. Contaminated land. Within Cannock Chase SAC zone of influence. Within Lichfield neighbourhood area. Adjacent to employment uses and Lichfield Trent Valley rail station.			e is proposed to be Brownfield site.
Available? No	Availability notes: Site is currently available within allocated employment area. Site is proposed to be removed from the employment area within local plan allocations document. Site has been promoted for alternative uses by landowner. Likely that alternative uses/schemes to be pursued.			
Achievable? Yes	Achievability notes: No known constraints to achievability. Remediation works at site likely to be required.			
ELAA category: N	•			

ELAA ID: 17	Location: Units 6-10, Mile Oak Business Centre		Settlement: Fazeley	Ward: Fazeley
SHLAA ID: n/a	Planning reference: n/a	rence: n/a Source: Allocated Potential use classes: B1/B2/B8		31/B2/B8
Site area (Ha): 0.3	Floor space (m²): 290	FTE jobs (estimate): -	ELAA map reference (Appendix D): Map 8	
Suitable? Yes	Suitability notes: Site is adjacent to Fazeley which is identified as a key sustainable settlement within the adopted Local Plan Strategy. Within Green Belt. Brownfield site. Agricultural land classification			

ELAA ID: 17	Location: Units 6-10, Mile Oak Business Centre	Settlement: Fazeley	Ward: Fazeley
	grade 2. Possibility of contaminated land. BAS within area.	1km of site. Within Fazel	ey neighbourhood
Available? No	Availability notes: Site is currently available within allocated employment area. Land owner has suggests site is likely to be required to access wider part of the employment area.		
Achievable? No	evable? Achievability notes: No known constraints to achievability.		
ELAA category:	Not available		

ELAA ID: 18	Location: Lonkhill Farm, Ashby Road		Settlement: Other rural	Ward: Mease Valley
SHLAA ID: n/a	Planning reference: n/a	Source: Expired planning permission	Potential use classes: B1/B2/B8	
Site area (Ha): 0.9	Floor space (m ²): 3225	FTE jobs (estimate): -	ELAA map reference (Appendix D): Map 11	
Suitable? Yes	Suitability notes: Site is outside of recognised settlement and is located within the rural area. Greenfield site. Agricultural buildings. Agricultural land classification grade 2.			
Available? No	Availability notes: Planning application expired. No evidence development is being pursued.			
Achievable? No	Achievability notes: No known constraints to achievability.			
ELAA category: N	Not available			

ELAA ID: 19	Location: Lyalvale Express, Express Estate, Fisherwick		Settlement: Other rural	Ward: Whittington & Streethay
SHLAA ID: n/a	Planning reference: n/a	Source: Expired planning permission	Potential use classes: B2	
Site area (Ha): 1.8	Floor space (m²): 1605	FTE jobs (estimate): -	ELAA map reference (Appendix D): Map 12	
Suitable? Yes	Suitability notes: Site is outside of recognised settlement and is located within the rural area. Greenfield site. Agricultural land classification grade 2. Protected trees within site. Within Whittington & Fisherwick neighbourhood area.			
Available? No	Availability notes: Planning application expired. No evidence development is being pursued.			
Achievable? No	Achievability notes: No known constraints to achievability.			
ELAA category:	Not available			

ELAA ID: 20	Location: Fazeley Saw Mills, Lichfield Street		Settlement: Fazeley Ward: Fazeley	
SHLAA ID: 73	Planning reference: n/a	Source: Expired planning permission	Potential use classes: B1c	
Site area (Ha): 0.5	Floor space (m²): 144	FTE jobs (estimate): -	ELAA map reference (Appendix D): Map 8	
Suitable? Yes	Suitability notes: Within Fazeley which is identified as a key sustainable settlement within the adopted Local Plan Strategy. Part of site is within flood zone 2. Brownfield site. Possibility of contaminated land. Agricultural land classification grade 3. BAS within 1km. Within conservation area. Listed building adjacent to site. Within Fazeley neighbourhood area.			
Available? No	Availability notes: Planning application expired. No evidence development is being pursued.			
Achievable?	Achievability notes: No known constraints to achievability.			

ELAA ID: 20	Location: Fazeley Saw Mills, Lichfield Street	Settlement: Fazeley	Ward: Fazeley	
No				
ELAA category: Not available				

ELAA ID: 21			Settlement: Burntwood	Ward: Chasetown
SHLAA ID: 316	Planning reference: n/a	Source: Allocated	Potential use classes:	n/a
Site area (Ha): 3.17	Floor space (m²): 11,288	FTE jobs (estimate): -	ELAA map reference (A	Appendix D): Map 1
Suitable? Yes	Suitability notes: Within Burntwood which is identified as a key sustainable settlement within the adopted Local Plan Strategy. Within allocated employment area. Not within employment area proposed for allocation within local plan allocations document. Site is proposed for residential allocation within local plan allocations document. Brownfield site. Possibility of contaminated land. Possibility of coal subsidence. Within Cannock Chase SAC zone of influence. Within 1km of SSSI. Within Forest of Mercia area. Within Burntwood neighbourhood area. Adjacent to residential and employment uses.			
Available? No	Availability notes: Site curre	ently under construction	for residential developm	ent.
Achievable? No	Achievability notes: Site currently under construction for residential development.			
ELAA category:	Not available			

ELAA ID: 22	Location: Land at Greenhough Road, Lichfield		Settlement: Lichfield	Ward: Leomansley
SHLAA ID: n/a	Planning reference: n/a	Source: Expired planning permission	Potential use classes: n/a	
Site area (Ha): 0.26	Floor space (m²): 2594	FTE jobs (estimate): -	ELAA map reference (Appendix D): Map 4	
Suitable? Yes	Suitability notes: Within Lichfield which is identified as a key sustainable settlement within the adopted Local Plan Strategy. Within allocated employment area. Not within employment area proposed for allocation within local plan allocations document. Site is proposed for residential allocation within local plan allocations document. Brownfield site. Possibility of contaminated land. Adjacent to conservation area. Within Cannock Chase SAC zone of influence. Within Lichfield neighbourhood area. Adjacent to residential and employment uses.			
Available? No	Availability notes: Site recently redeveloped for residential use. See housing small sites and completions schedule.			
Achievable?	Achievability notes: Site recently redeveloped for residential use. See housing small sites and completions schedule.			
ELAA category:	Not available			

ELAA ID: 23	Location: Land at Lichfield South, Birmingham Road	Settlement: Fradley	Ward: Alrewas & Fradley
Site with full planning permission (see table C1).			
ELAA category: A	vailable		

ELAA ID: 24	Location: UK Pallet Express, Wood End Lane		Settlement: Fradley	Ward: Alrewas & Fradley
SHLAA ID: n/a	Planning reference: n/a	Source: Allocated	Potential use classes: E	31/B2/B8

ELAA ID: 24	Location: UK Pallet Express,	Wood End Lane	Settlement: Fradley	Ward: Alrewas & Fradley
Site area (Ha): 8.66	Floor space (m ²): 4552	FTE jobs (estimate): 120	ELAA map reference (#	Appendix D): Map 2
Suitable? Yes	Suitability notes: Within Fradley Park which is an allocated employment area adjacent to the village of Fradley which is identified as a key sustainable settlement within the adopted Local Plan Strategy. Within employment area proposed for allocation within local plan allocations document. Brownfield site. Agricultural land classification grade 3. Possibility of contaminated land. Within Cannock Chase SAC zone of influence. BAS within 1km of site. Within Fradley neighbourhood area.			ed Local Plan Strategy. document. Brownfield Within Cannock Chase
Available?	Availability notes: Site is cur	rently available within a	located employment are	a. Planning application
No	for redevelopment expired.			
Achievable?	Achievability notes: No known constraints to achievability.			
ELAA category:	Available			

ELAA ID: 25	Location: Former Olaf Johnson site, Cannock Road		Settlement: Burntwood	Ward: Chasetown
SHLAA ID: 253	Planning reference: n/a	Source: Call for sites	Potential use classes:	n/a
Site area (Ha): 2.4	Floor space (m ²): 7800	FTE jobs (estimate): -	ELAA map reference (A	Appendix D): Map 1
Suitable? Yes	Suitability notes: Within Burntwood which is identified as a key sustainable settlement within the adopted Local Plan Strategy. Within allocated town centre boundary. Not within employment area proposed for allocation within local plan allocations document. Brownfield site. Possibility of contaminated land. Possibility of coal subsidence. Within Cannock Chase SAC zone of influence. Within 1km of SSSI. Within Forest of Mercia area. Within Burntwood neighbourhood area. Adjacent to residential and employment uses.			
Available? No	Availability notes: Planning permission granted for retail development (Ref: 16/01379/FULM). Site not considered to no longer be available for employment development.			
Achievable? No	Achievability notes: No known constraints to achievability.			
ELAA category:	Not available			

ELAA ID: 26	Location: Units 10-11, Burntwood Business Park		Settlement: Burntwood	Ward: Chasetown
SHLAA ID: n/a	Planning reference: n/a	Source: Allocation/Call for sites	Potential use classes:	n/a
Site area (Ha): 1.5	Floor space (m²): 5375	FTE jobs (estimate): 115	ELAA map reference	(Appendix D): Map 1
Suitable? Yes	Suitability notes: Within Burntwood which is identified as a key sustainable settlement within the adopted Local Plan Strategy. Within employment area proposed for allocation within local plan allocations document. Brownfield site. Possibility of contaminated land. Possibility of coal subsidence. Within Cannock Chase SAC zone of influence. Within 1km of SSSI. Within Forest of Mercia area. Within Burntwood neighbourhood area. Adjacent to residential and employment uses.			
Available? Yes	Availability notes: Site is currently available within allocated employment area. Within employment area proposed for allocation within local plan allocations document. Site has been promoted by landowner and/or agent for employment uses.			• •
Achievable? Yes	Achievability notes: No known constraints to achievability.			
ELAA category: A	Available			

ELAA ID: 27	Location: Land off Cannel Road, Burntwood Business Park	Settlement: Burntwood	Ward: Chasetown		
Site with full planning permission (see table C1).					
ELAA category: Available					

ELAA ID: 28	,,,		Settlement: Burntwood	Ward: Chase Terrace
SHLAA ID: 174	Planning reference: n/a	Source: Allocation/Call for sites	Potential use classes: n/a	
Site area (Ha): 0.33	Floor space (m ²): 1073	FTE jobs (estimate): -	ELAA map reference (Appendix D): Map 1	
Suitable? Yes	Suitability notes: Within Burntwood which is identified as a key sustainable settlement within the adopted Local Plan Strategy. Within allocated employment area. Not within employment area proposed for allocation within local plan allocations document. Brownfield site. Possibility of contaminated land. Site is within 1km of SSSI. Within Cannock Chase SAC zone of influence. Within Forest of Mercia area. Within Burntwood neighbourhood area. Adjacent to residential and employment uses.			
Available? No	Availability notes: Site currently under construction for residential use.			
Achievable? No	Achievability notes: Site currently under construction for residential use.			
ELAA category: N	lot available			

ELAA ID: 29	Location: Armitage Shanks, land at Old Road, Armitage		Settlement: Armitage	Ward: Armitage with Handsacre
SHLAA ID: 92	Planning reference: n/a	Source: Allocation	Potential use classes: r	
Site area (Ha):	Floor space (m ²): 7848	FTE jobs (estimate): -	ELAA map reference (A	, ·
2.2 Suitable?	Suitability notes: Within Arn	nitage with Handsacre w	hich is identified as a kev	sustainable settlement
Yes	Suitability notes: Within Armitage with Handsacre which is identified as a key sustainable settlement within the adopted Local Plan Strategy. Within allocated employment area. Not within employment area proposed for allocation within local plan allocations document. Brownfield site. Possibility of contaminated land. Possible coal subsidence. Within Cannock Chase SAC zone of influence. Within Armitage with Handsacre neighbourhood area. Adjacent to residential and employment uses.			
Available? No	Availability notes: Known that site is no longer needed for business use and alternative uses have been proposed.			
Achievable? Yes	Achievability notes: No known constraints to achievability.			
ELAA category: N	lot available			

ELAA ID: 30	•		Settlement: Kings Bromley	Ward: Armitage with Handsacre
SHLAA ID: n/a	Planning reference: n/a	Source: Call for sites	Potential use classes:	n/a
Site area (Ha): 1.3	Floor space (m²): 1250 FTE jobs (estimate): - ELAA map reference (Appendix D): N		Appendix D): Map 14	
Suitable? No	Suitability notes: Site is outside of settlement not identified as a key settlement within the adopted Local Plan Strategy. Within rural area. Greenfield site. Agricultural buildings. Agricultural land classification grades 2 and 4. Protected trees within site. Part of site is within flood zone 2. Within Whittington & Fisherwick neighbourhood area. Within Cannock Chase SAC zone of influence.			
Available?	Availability notes: Site is currently in agricultural use. Promoted by landowner/agent for			
Yes	employment and residential	uses.		

ELAA ID: 30	Location: Eastfields Farm, Alrewas Road	Settlement: Kings Bromley	Ward: Armitage with Handsacre
Achievable? Yes	Achievability notes: No known constraints to ac	hievability.	
ELAA category: Not available			

ELAA ID: 31	Location: Land north of Bassetts Pole, Canwell		Settlement: Other rural	Ward: Bourne Vale
SHLAA ID: 107	Planning reference: n/a	Source: Call for sites	Potential use classes:	B1/B2/B8
Site area (Ha): 3.0	Floor space (m²): 15,000	FTE jobs (estimate): -	ELAA map reference (A	Appendix D): Map 8
Suitable? No	Suitability notes: Site is outside of recognised settlement and is located within the rural area. Greenfield site. Within Green Belt. Agricultural land classification grade 3. Protected trees within site. BAS within 1km.			
Available? Yes	Availability notes: Site currently in agricultural use. Promoted by landowner/agent for employment and residential uses.			
Achievable? Yes	Achievability notes: No known constraints to achievability.			
ELAA category: N	Not available			

ELAA ID: 32	Location: Land west of Shenstone, Lynn Lane		Settlement: Shenstone	Ward: Shenstone
SHLAA ID: 183	Planning reference: n/a Source: Call for sites Potential use classes: n/a		n/a	
Site area (Ha): 12.0	Floor space (m ²): 40,500	FTE jobs (estimate): -	ELAA map reference (A	Appendix D): Map 7
Suitable? No	Suitability notes: Adjacent to Shenstone which is identified as a key sustainable settlement within the adopted Local Plan Strategy. Adjacent to allocated employment area. Greenfield site. Within Green Belt. Within Cannock Chase SAC zone of influence. Agricultural land classification grades 2 and 3. Part of site within Flood Zones 2 and 3. Protected trees within site. BAS within 1km. Within Shenstone neighbourhood area. Adjacent to residential and employment uses.			
Available? Yes	Availability notes: Site currently in agricultural use. Promoted by landowner/agent for employment and residential uses.			
Achievable? Yes	Achievability notes: No known constraints to achievability.			
ELAA category: N	Not available			

ELAA ID: 33			Settlement: Shenstone	Ward: Shenstone
SHLAA ID: 275	Planning reference: n/a	Source: Call for sites	Potential use classes:	n/a
Site area (Ha): 2.6	Floor space (m ²): 6245	FTE jobs (estimate): -	ELAA map reference (Appendix D): Map 7	
Suitable? No	the adopted Local Plan Strat Green Belt. Within Cannock 3. Part of site within Flood Zo	Suitability notes: Adjacent to Shenstone which is identified as a key sustainable settlement within the adopted Local Plan Strategy. Adjacent to allocated employment area. Greenfield site. Within Green Belt. Within Cannock Chase SAC zone of influence. Agricultural land classification grades 2 and 3. Part of site within Flood Zones 2 and 3. Protected trees within site. BAS within 1km. Within Shenstone neighbourhood area. Adjacent to residential and employment uses.		
Available? Yes	Availability notes: Site currently in agricultural use. Promoted by landowner/agent for employment and residential uses.			
Achievable? Yes	Achievability notes: No known constraints to achievability.			

ELAA ID: 33	Location: Land south of Birchbrook industrial park, Lynn Lane	Settlement: Shenstone	Ward: Shenstone	
ELAA category: Not available				

lanning reference: n/a oor space (m²): 8385 Litability notes: Adjacent to ne adopted Local Plan Strate reen Belt. Within Cannock (egy. Adjacent to allocate Chase SAC zone of influe	ed employment area. Greence. Agricultural land cla	Appendix D): Map 7 ble settlement within enfield site. Within assification grades 2 and
uitability notes: Adjacent to ne adopted Local Plan Strate reen Belt. Within Cannock (o Shenstone which is ide egy. Adjacent to allocate Chase SAC zone of influe	ntified as a key sustainal d employment area. Gre nce. Agricultural land cla	ble settlement within eenfield site. Within assification grades 2 and
ne adopted Local Plan Strate reen Belt. Within Cannock (egy. Adjacent to allocate Chase SAC zone of influe	ed employment area. Greence. Agricultural land cla	eenfield site. Within assification grades 2 and
nenstone neighbourhood ar			=
vailability notes: Site currently notes.	ntly in agricultural use. P	Promoted by landowner/	agent for employment
Achievability notes: No known constraints to achievability.			
c	railability notes: Site curre d residential uses.	railability notes: Site currently in agricultural use. Find residential uses. This is a chievability notes: No known constraints to achievable.	hievability notes: No known constraints to achievability.

ELAA ID: 35	Location: Dunmore Hay Lane, Fradley		Settlement: Fradley	Ward: Alrewas & Fradley
SHLAA ID: 126	Planning reference: n/a	Source: Call for sites	Potential use classes: B1	
Site area (Ha): 1.9	Floor space (m²): 6175	FTE jobs (estimate): -	ELAA map reference (Appendix D): Map 2	
Suitable? No	Suitability notes: Adjacent to Fradley which is identified as a key sustainable settlement within the adopted Local Plan Strategy. Greenfield site. Within Cannock Chase SAC zone of influence. Agricultural land classification grade 3. Within Fradley neighbourhood area. Adjacent to residential and employment uses.			
Available? Yes	Availability notes: Site currently in agricultural use. Promoted by landowner/agent for employment and residential uses.			
Achievable? Yes	Achievability notes: No known constraints to achievability.			
ELAA category: N	Not available			

ELAA ID: 36			Settlement: Other rural	Ward: Bourne Vale
SHLAA ID: 374	Planning reference: n/a	Source: Call for sites	Potential use classes: B1/B2/B8	
Site area (Ha): 6.4	Floor space (m ²): 32,000	FTE jobs (estimate): -	ELAA map reference (Appendix D): Map 8	
Suitable? No	Suitability notes: Site is outside of recognised settlement and is located within the rural area. Greenfield site. Within Green Belt. Agricultural land classification grade 3. Protected trees within site. BAS within 1km.			
Available? Yes	Availability notes: Site currently in agricultural use. Promoted by landowner/agent for employment and residential uses.			
Achievable? Yes	Achievability notes: No known constraints to achievability.			
ELAA category: N	lot available			

ELAA ID: 37			Settlement: Other rural	Ward: Bourne Vale
SHLAA ID: 374	Planning reference: n/a	Source: Call for sites	Potential use classes: E	31/B2/B8
Site area (Ha): 37.2	Floor space (m²): 133,300 FTE jobs (estimate): -		ELAA map reference (A	Appendix D): Map 9
Suitable? No	Suitability notes: Site is outside of recognised settlement and is located within the rural area. Greenfield site. Within Green Belt. Agricultural land classification grade 3. Protected trees within site. BAS within 1km.			
Available? Yes	Availability notes: Site currently in agricultural use. Promoted by landowner/agent for employment and residential uses.			
Achievable? Yes	Achievability notes: No known constraints to achievability.			
ELAA category: N	Not available			

ELAA ID: 38	Location: Land at Easthill, Fradley	Settlement: Fradley	Ward: Alrewas & Fradley		
Site with full plan	Site with full planning permission (see table C1).				
ELAA category: A	ELAA category: Available				

ELAA ID: 39	Location: Fradley West		Settlement: Fradley	Ward: Alrewas & Fradley
SHLAA ID: 250	Planning reference: n/a	Source: Call for sites	Potential use classes: B1/B2/B8	
Site area (Ha): 30.0	Floor space (m²): 107,500	FTE jobs (estimate): -	ELAA map reference (Appendix D): Map 2	
Suitable? No	Suitability notes: Adjacent to Fradley which is identified as a key sustainable settlement within the adopted Local Plan Strategy. Adjacent to allocated employment area. Adjacent to village settlement boundary and employment area proposed within local plan allocations. Part brownfield part greenfield site. Possible contaminated land. Within Cannock Chase SAC zone of influence. Agricultural land classification grade 3. BAS within 1km. Within Fradley neighbourhood area. Adjacent to residential and employment uses. Line of HS2 within site.			
Available?	Availability notes: Promoted by landowner/agent for residential and employment uses historically.			
Yes	Promotion is currently for primarily residential development.			
Achievable? Yes	Achievability notes: No known constraints to achievability.			
ELAA category:	Not available			

ELAA ID: 40	Location: Land at Common Lane		Settlement: Whittington	Ward: Whittington
SHLAA ID: 226	Planning reference: n/a	n/a Source : Call for sites Potential use classes : B1/B2/B8		31/B2/B8
Site area (Ha): 0.78	Floor space (m²): 2535	FTE jobs (estimate): -	ELAA map reference (Appendix D): Map 12	
Suitable? No	Suitability notes: Adjacent to Whittington which is identified as a key sustainable settlement within the adopted Local Plan Strategy. Within Green Belt. Greenfield site. Within Cannock Chase SAC zone of influence. Agricultural land classification grades 2 & 3. Adjacent to conservation area. Protected trees within site. Within Whittington & Fisherwick neighbourhood area. Adjacent to residential uses.			
Available? Yes	Availability notes: Site currently in agricultural use. Promoted by landowner/agent for employment and residential uses.			
Achievable? Yes	Achievability notes: No known constraints to achievability.			
ELAA category: N	Not available			

ELAA ID: 41	Location: Former Norgren si	te, Eastern Avenue	Settlement: Lichfield	Ward: Stowe
SHLAA ID: 255	Planning reference: n/a	Source: Allocated	Potential use classes: n/a	
Site area (Ha): 4.1	Floor space (m²): 14,620	FTE jobs (estimate): -	ELAA map reference (Appendix D): Map 3	
Suitable? Yes	Suitability notes: Within Lichfield which is identified as a key sustainable settlement within the adopted Local Plan Strategy. Within allocated employment area. Not within employment area proposed for allocation within local plan allocations document. Site proposed for mixed use residential and retail allocation within local plan allocations. Brownfield site. Possibility of contaminated land. Within Cannock Chase SAC zone of influence. Within Lichfield neighbourhood area. Adjacent to residential and employment uses.			mployment area for mixed use Possibility of
Available? No	Availability notes: Site recently redeveloped for retail use, planning application for residential element of site submitted May 2019.			
Achievable? Yes	Achievability notes: No known constraints to achievability.			
ELAA category: N	lot available			

ELAA ID: 42			Settlement: Other rural	Ward: Longdon
SHLAA ID: n/a	Planning reference: n/a	Source: Desktop survey	Potential use classes: B1/B2/B8	
Site area (Ha): 5.25	Floor space (m²): 18,802	FTE jobs (estimate): -	ELAA map reference (Appendix D): Map 15	
Suitable? No	Suitability notes: Site is outside of recognised settlement and is located within the rural area. Part greenfield part brownfield site. Within Green Belt. Agricultural land classification grade 3. Adjacent to flood zone 2 and 3. Protected trees within site. BAS within 1km. Within Cannock Chase SAC zone of influence. Within Longdon neighbourhood area.			
Available? No	Availability notes: Site curre	ently in use. Site identifie	d in employment land re	eview 2012.
Achievable? Yes	Achievability notes: No known constraints to achievability.			
ELAA category:	Not available			

ELAA ID: 43	Location: Land north of Fradley Lane		Settlement: Fradley	Ward: Alrewas & Fradley
SHLAA ID: 66	Planning reference: n/a	Source: Call for sites	Potential use classes:	B1
Site area (Ha): 4.76	Floor space (m²): 15,472	FTE jobs (estimate): -	ELAA map reference (Appendix D): Map 2	
Suitable? No	Suitability notes: Adjacent to Fradley which is identified as a key sustainable settlement within the adopted Local Plan Strategy. Greenfield site. Within Cannock Chase SAC zone of influence. Agricultural land classification grade 3. Within Fradley neighbourhood area.			
Available? Yes	Availability notes: Site currently in agricultural use. Promoted by landowner/agent for employment and residential uses.			
Achievable? Yes	Achievability notes: No known constraints to achievability.			
ELAA category:	Not available			

ELAA ID: 44	Location: Land at junction of A51 and A515, Stafford Road		Settlement: Lichfield	Ward: Chadsmead
SHLAA ID: 208	Planning reference: n/a	Source: Desktop survey	Potential use classes: n/a	
Site area (Ha): 3.91	Floor space (m²): 12,702	FTE jobs (estimate): -	ELAA map reference (Appendix D): Map 6	

ELAA ID: 44	Location: Land at junction of A51 and A515, Stafford Road	Settlement: Lichfield	Ward: Chadsmead
Suitable? Yes	Suitability notes: Closely located to Lichfield which is identified as a key sustainable settlement within the adopted Local Plan Strategy. Not closely located to allocated employment area. Within Green Belt. Greenfield site. Within Cannock Chase SAC zone of influence. Agricultural land classification grade 3. BAS within 1km. Protected trees within site. Within Lichfield neighbourhood area.		
Available? No	Availability notes: Site currently in agricultural use. Site identified in employment land review 2012.		
Achievable? Yes	Achievability notes: No known constraints to achievability.		
ELAA category:	Not available		

ELAA ID: 45	Location: Land at Hilliards Cross		Settlement: Fradley	Ward: Alrewas & Fradley
SHLAA ID: n/a	Planning reference: n/a	Source: Allocated	Potential use classes: B1/B2/B8	
Site area (Ha): 1.63	Floor space (m²): 17,546	FTE jobs (estimate): 365	ELAA map reference (Appendix D): Map 2	
Suitable? Yes	Suitability notes: Adjacent to Fradley Park which is an allocated employment area adjacent to the village of Fradley which is identified as a key sustainable settlement within the adopted Local Plan Strategy. Within employment area proposed for allocation within local plan allocations document. Previously allocated for hotel use. Part brownfield part greenfield site. Agricultural land classification grade 3. Within Cannock Chase SAC zone of influence. Within Fradley neighbourhood area.			
Available? Yes	Availability notes: Site is currently available within allocated employment area. Promoted by landowner/agent for employment uses.			
Achievable? Yes	Achievability notes: No known constraints to achievability.			
ELAA category: Available				

ELAA ID: 46	Location: Land north of Armitage Shanks		Settlement: Armitage	Ward: Armitage with Handsacre	
SHLAA ID: 92	Planning reference: n/a	Source: Allocation	Potential use classes: n/a		
Site area (Ha): 3.58	Floor space (m²): 12,793	FTE jobs (estimate): -	ELAA map reference (Appendix D): Map 10		
Suitable? Yes	Suitability notes: Adjacent Armitage with Handsacre which is identified as a key sustainable settlement within the adopted Local Plan Strategy. Within allocated employment area. Not within employment area proposed for allocation within local plan allocations document. Brownfield site. Possibility of contaminated land. Possible coal subsidence. Within Cannock Chase SAC zone of influence. Adjacent to conservation area. Protected trees within site. BAS within 1km. Within Armitage with Handsacre neighbourhood area. Adjacent to residential and employment uses.				
Available? No	Availability notes: Site is currently available within allocated employment area. Site is proposed to be removed from employment area through local plan allocations. Evidence suggests site is no longer available for employment use.				
Achievable? Yes	Achievability notes: No known constraints to achievability.				
ELAA category: Not available					

ELAA ID: 47	Location: Land at Cricket Lane		Settlement: Lichfield	Ward: St Johns
SHLAA ID: n/a	Planning reference: 18/01217/OUTFLM	Source: Allocated	Potential use classes: n/a	
Site area (Ha): 13.2	Floor space (m²): 47,300	FTE jobs (estimate): -	ELAA map reference (Appendix D): Map 5	

ELAA ID: 47	Location: Land at Cricket Lane	Settlement: Lichfield	Ward: St Johns
Suitable? Yes	Suitability notes: Within Lichfield which is identified as a key sustainable settlement within the adopted Local Plan Strategy. Part of the Cricket Lane Strategic Development Allocation within the Local Plan Strategy and is allocated for employment use. Greenfield site. Possibility of contaminated land. Within Cannock Chase SAC zone of influence. Agricultural land classification grade 2. Within Lichfield neighbourhood area. Adjacent to residential uses.		
Available? Yes	Availability notes: Site allocated for employment use. Planning application for mixed use development of whole strategic development allocation submitted.		
Achievable? Yes	Achievability notes: No known constraints to achievability.		
ELAA category: Available			

ELAA ID: 48	Location: Rugeley Power Station		Settlement: East of Rugeley	Ward: Armitage with Handsacre	
SHLAA ID: 131 & 292	Planning reference: n/a	Source: Call for sites	Potential use classes: B1/B2/B8		
Site area (Ha): 83.76 ²	Floor space (m²): -	FTE jobs (estimate): -	ELAA map reference (Appendix D): Map 10		
Suitable? Yes	Suitability notes: Adjacent to and includes part of the East of Rugeley Strategic Development Allocation. Part of large cross boundary site proposed for allocation within the local plan allocations document. Site is adjacent to urban area of Rugeley (within Cannock Chase District). Part of Rugeley Power Station site which has ceased power generation. Mostly brownfield with some greenfield elements (sports provision). Majority of site is classified as urban with parts grade 3 and 4 agricultural land. Within Cannock Chase SAC zone of influence. Contaminated land. Protected trees adjacent to site. Within Armitage with Handsacre neighbourhood area.				
Available? No	Availability notes: Power station has closed and ceased power generation. Site is known to be available for redevelopment. Power station site is proposed for allocation within the local plan allocations document. Timescales and level of demolition/remediation prior to redevelopment currently unknown. Latest information from land owner suggests site to be redeveloped for primarily residential purposes and therefore unlikely to be available for employment uses at this stage.				
Achievable? Yes	Achievability notes: Landowner indicates that redevelopment of site for range of uses is considered to be viable.				
ELAA category: N	1 11 11 11 1				

ELAA ID: 49	Location: Land south of Fradley South		Settlement: Fradley	Ward: Alrewas & Fradley
SHLAA ID: 99	Planning reference: n/a	Source: Allocated	Potential use classes: B1/B2/B8	
Site area (Ha): 3.9	Floor space (m²): 13,975	FTE jobs (estimate): -	ELAA map reference (Appendix D): Map 2	
Suitable? Yes	Suitability notes: Within Fradley Park which is an allocated employment area adjacent to the village of Fradley which is identified as a key sustainable settlement within the adopted Local Plan Strategy. Within employment area proposed for allocation within local plan allocations document. Brownfield site. Agricultural land classification grade 3. Possibility of contaminated land. Within Cannock Chase SAC zone of influence. BAS within 1km of site. Within Fradley neighbourhood area.			
Available? No	Availability notes: Site is currently available within allocated employment area. Site has been promoted for residential uses and is not considered to be available for employment uses.			
Achievable?	Achievability notes: No known constraints to achievability.			
ELAA category:	Not available			

² Not included in total set out at table 4.1.

ELAA ID: 50	Location: Land rear of Wellington Crescent,		Settlement: Fradley	Ward: Alrewas & Fradley
SHLAA ID: n/a	Planning reference: n/a	Source: Allocated	Potential use classes:	B1/B2/B8
Site area (Ha): 7.9	Floor space (m²): 27,950	FTE jobs (estimate): 569	ELAA map reference (Appendix D): Map 2	
Suitable? Yes	Suitability notes: Adjacent to Fradley Park which is an allocated employment area adjacent to the village of Fradley which is identified as a key sustainable settlement within the adopted Local Plan Strategy. Within employment area proposed for allocation within local plan allocations document. Greenfield site. Agricultural land classification grade 3. Within Cannock Chase SAC zone of influence. Within Fradley neighbourhood area.			e adopted Local Plan llocations document.
Available? No	Availability notes: Promoted by landowner/agent for employment uses.			
Achievable? No	Achievability notes: No known constraints to achievability.			
ELAA category:	Available			

ELAA ID: 51	Location: Midlands Go Kart,	Wood End Lane	Settlement: Fradley	Ward: Alrewas & Fradley
SHLAA ID: n/a	Planning reference: n/a	Source: Call for sites	Potential use classes: E	31/B2/B8
Site area (Ha): 0.9	Floor space (m²): 3128	FTE jobs (estimate): -	ELAA map reference (Appendix D): Map 2	
Suitable? No	Suitability notes: Adjacent to Fradley Park which is an allocated employment area adjacent to the village of Fradley which is identified as a key sustainable settlement within the adopted Local Plan Strategy. Adjacent to employment area proposed for allocation within local plan allocations document. Brownfield site. Currently in commercial use. Agricultural land classification grade 3. Possibility of contaminated land. Within Cannock Chase SAC zone of influence. Within Fradley neighbourhood area.			
Available? No	Availability notes: Promoted by landowner/agent for employment uses. Site currently in commercial use as go karting business.			
Achievable? Yes	Achievability notes: No known constraints to achievability.			
ELAA category:	Not available			

ELAA ID: 52	Location: Orchard Farm, Fra	dley	Settlement: Fradley	Ward: Alrewas & Fradley
SHLAA ID: n/a	Planning reference: n/a	Source: Call for sites	Potential use classes: B1/B2/B8	
Site area (Ha): 10.0	Floor space (m ²): 35,475	FTE jobs (estimate): -	ELAA map reference (Appendix D): Map 2	
Suitable? No	Suitability notes: Adjacent to Fradley Park which is an allocated employment area adjacent to the village of Fradley which is identified as a key sustainable settlement within the adopted Local Plan Strategy. Adjacent to employment area proposed for allocation within local plan allocations document. Greenfield site. Agricultural land classification grade 3. Within Cannock Chase SAC zone of influence. Within Streethay neighbourhood area.			
Available? Yes	Availability notes: Promoted by landowner/agent for employment uses.			
Achievable? Yes	Achievability notes: No known constraints to achievability.			
ELAA category:	Not available			

ELAA ID: 53	Location: North of Trent Valley Trading Estate, Station Road, Rugeley	Settlement: Other rural	Ward: Colton & the Ridwares	
Site under construction (see table C1).				

ELAA ID: 53	Location: North of Trent Valley Trading Estate, Station Road, Rugeley	Settlement: Other rural	Ward: Colton & the Ridwares	
ELAA category: Available				

ELAA ID: 54	Location: Mile Oak Farm, Plantation Lane, Mile Oak	Settlement: Other rural	Ward: Fazeley	
Site with full planning permission (see table C1).				
ELAA category: A	vailable			

ELAA ID: 55	Location: Land east of Birmingham Road, Lichfield	Settlement: Lichfield	Ward: St Johns	
Site with full planning permission (see table C1).				
ELAA category: A	vailable			

ELAA ID: 56	Location: Bromley Hayes Garden Centre, Shaw Lane	Settlement: Other rural	Ward: Armitage with Handsacre			
Site with full planning permission (see table C1).						
ELAA category: A	ELAA category: Available					

ELAA ID: 57	Location: Common Barn Farm, Tamworth Road, Whittington Heath	Settlement: Other rural	Ward: Bourne Vale		
Site with full planning permission (see table C1).					
ELAA category: A	ELAA category: Available				

ELAA ID: 58	Location: Roxanne UK, Wood End Lane, Fradley	Settlement: Fradley	Ward: Fradley			
Site is under construction (see table C1).						
ELAA category: Av	ELAA category: Available					

ELAA ID: 59	Location: Former Naturana, Eastern Avenue, Lichfield	Settlement: Lichfield	Ward: Stowe		
Site is under construction (see table C1).					
ELAA category: A	ELAA category: Available				

ELAA ID: 60	Location: Hanger 11 to 13, Common Lane, Fradley	Settlement: Fradley	Ward: Fradley		
Site is under construction (see table C1).					
ELAA category: A	ELAA category: Available				

ELAA ID: 61	Location: North of Sutton Road, Mile Oak		Settlement: Fazeley, Mile Oak & Bonehill	Ward: Fazeley
SHLAA ID: n/a	Planning reference: n/a	Source: Call for sites Potential use classes: B1/B2/B8		31/B2/B8
Site area (Ha): 1.6	Floor space (m²): 4152	FTE jobs (estimate): -	:- ELAA map reference (Appendix D): Map 8	
Suitable? No	Suitability notes: Adjacent Fazeley which is identified as a key sustainable settlement within the adopted Local Plan Strategy. Adjacent to employment uses. Within Green Belt. Greenfield site. Agricultural land classification grade 2. BAS within 1km. Possible contaminated land. Within Fazeley neighbourhood area.			
Available? Yes	Availability notes: Promote	ed by landowner/agent fo	r employment uses.	

ELAA ID: 61	Location: North of Sutton Road, Mile Oak	Settlement: Fazeley, Mile Oak & Bonehill	Ward: Fazeley
Achievable? Achievability notes: No known constraints to achievability. Access issues would need to be considered.			
ELAA category: N	lot available		

Location: North of Drayton Manor Drive		Settlement: Fazeley, Mile Oak & Bonehill	Ward: Fazeley
Planning reference: n/a	Source: Call for sites	Potential use classes: E	31/B2/B8
Floor space (m ²): 11,825	FTE jobs (estimate): -	ELAA map reference (Appendix D): Map 8	
Suitability notes: Adjacent Fazeley which is identified as a key sustainable settlement within the adopted Local Plan Strategy. Adjacent to employment uses and theme park. Within Green Belt. Greenfield site. Agricultural land classification grade 3. Protected trees within site. Adjacent flood zones 2 and 3. BAS within 1km. Possible contaminated land. Within Fazeley neighbourhood area.			Vithin Green Belt. site. Adjacent flood
Availability notes: Promoted	d by landowner/agent for	r employment uses.	
Achievability notes: No known constraints to achievability.			
	Floor space (m²): 11,825 Suitability notes: Adjacent F adopted Local Plan Strategy. Greenfield site. Agricultural zones 2 and 3. BAS within 1k Availability notes: Promoted	Floor space (m²): 11,825 FTE jobs (estimate): - Suitability notes: Adjacent Fazeley which is identified adopted Local Plan Strategy. Adjacent to employmen Greenfield site. Agricultural land classification grade 2 zones 2 and 3. BAS within 1km. Possible contaminate Availability notes: Promoted by landowner/agent for	Planning reference: n/a Floor space (m²): 11,825 FTE jobs (estimate): - Suitability notes: Adjacent Fazeley which is identified as a key sustainable sett adopted Local Plan Strategy. Adjacent to employment uses and theme park. W Greenfield site. Agricultural land classification grade 3. Protected trees within zones 2 and 3. BAS within 1km. Possible contaminated land. Within Fazeley new Availability notes: Promoted by landowner/agent for employment uses.

ELAA ID: 63	Location: South of Leavesley, East of A38		Settlement: Other rural	Ward: Alrewas & Fradley
SHLAA ID: n/a	Planning reference: n/a	Source: Call for sites	Potential use classes:	B1/B2/B8
Site area (Ha): 3.7	Floor space (m²): 14,800	FTE jobs (estimate): -	ELAA map reference (Appendix D): Map 2
Suitable? No	Suitability notes: Adjacent Fradley which is identified as a key sustainable settlement within the adopted Local Plan Strategy. Site is on opposite side of trunk road to settlement. Greenfield site. Agricultural land classification grade 3. Within Cannock Chase SAC zone of influence. Within Fradley neighbourhood area.			ent. Greenfield site.
Available? Yes	Availability notes: Promote	ed by landowner/agent fo	r employment uses.	
Achievable? Yes	Achievability notes: No known constraints to achievability.			
ELAA category: N	Not available			

ELAA ID: 64	Location: West of Fox Lane		Settlement: Other rural	Ward: Alrewas & Fradley
SHLAA ID: n/a	Planning reference: n/a	Source: Call for sites	Potential use classes:	B1/B2/B8
Site area (Ha): 7.6	Floor space (m²): 27,152	FTE jobs (estimate): -	ELAA map reference (Appendix D): Map 2
Suitable? No	Suitability notes: Adjacent Alrewas which is identified as a key sustainable settlement within the adopted Local Plan Strategy. Greenfield site. Agricultural land classification grade 3. Ground water flooding. Within Cannock Chase SAC zone of influence. Within Fradley neighbourhood area.			ade 3. Ground water
Available? Yes	Availability notes: Promote	d by landowner/agent fo	r employment uses.	
Achievable? Yes	Achievability notes: No known constraints to achievability.			
ELAA category:	Not available			

ELAA ID: 65	Location: South of Fradley Park		Settlement: Fradley	Ward: Alrewas & Fradley
SHLAA ID: n/a	Planning reference: n/a	Source: Call for sites	Potential use classes:	31/B2/B8

ELAA ID: 65	Location: South of Fradley P	ark	Settlement: Fradley	Ward: Alrewas & Fradley
Site area (Ha): 14.3	Floor space (m²): 50,525	FTE jobs (estimate): -	ELAA map reference (A	Appendix D): Map 2
Suitable? No	Suitability notes: Adjacent to Fradley Park which is an allocated employment area adjacent to the village of Fradley which is identified as a key sustainable settlement within the adopted Local Plan Strategy. Adjacent to employment area proposed for allocation within local plan allocations document. Greenfield site. Agricultural land classification grade 3. Within Cannock Chase SAC zone of influence. Within Streethay neighbourhood area.			adopted Local Plan an allocations
Available? Yes	Availability notes: Promoted	d by landowner/agent for	r employment uses.	
Achievable? Yes	Achievability notes: No known constraints to achievability.			
ELAA category:	Not available			

ELAA ID: 66	Location: South of Canwell	Estate, Canwell	Settlement: Other rural	Ward: Bourne Vale
SHLAA ID: 102	Planning reference: n/a	Source: Call for sites	Potential use classes:	B1/B2/B8
Site area (Ha): 3.2	Floor space (m²): 11,800	FTE jobs (estimate): -	- ELAA map reference (Appendix D): Map 9	
Suitable? No	Suitability notes: Site is our Greenfield site. Within Gre site. BAS within 1km.	U		
Available? Yes	Availability notes: Site current and residential uses.	rently in agricultural use. F	romoted by landowner/	agent for employment
Achievable? Yes	Achievability notes: No kno	own constraints to achieva	ability.	
ELAA category: N	Not available			

ELAA ID: 67	Location: Drayton Manor Inc	dustrial Estate	Settlement: Fazeley, Mile Oak & Bonehill	Ward: Fazeley
SHLAA ID: n/a	Planning reference: n/a	Source: Call for sites	Potential use classes: B1/B2/B8	
Site area (Ha): 16.6	Floor space (m ²): 59,075	FTE jobs (estimate): -	ELAA map reference (Appendix D): Map 8	
Suitable? No	Suitability notes: Adjacent For adopted Local Plan Strategy. Belt. Brownfield site. Agricult water flooding. Protected the Possible contaminated land.	Currently in employmer tural land classification gees adjacent to site. Adja	nt use. Adjacent to theme rade 3. Within flood zone cent flood zones 2 and 3.	park. Within Green es 2 and 3 and ground
Available? Yes	Availability notes: Promoted	d by landowner/agent for	r employment uses.	
Achievable? Yes	Achievability notes: No known constraints to achievability.			
ELAA category: N	lot available			

ELAA ID: 68			Settlement: Other rural	Ward: Bourne Vale
SHLAA ID: 88	Planning reference: n/a	Source: Call for sites	Potential use classes: B1/B2/B8	
Site area (Ha): 3.5	Floor space (m ²): 12,900	FTE jobs (estimate): -	ELAA map reference (Appendix D): Map 8	
Suitable? No	Suitability notes: Site is outs Greenfield site. Within Green water flooding.	-		

ELAA ID: 68	Location: North of Slade Road, Canwell	Settlement: Other rural	Ward: Bourne Vale
Available? Yes	Availability notes: Site currently in agricultural use and residential uses.	Promoted by landowner/a	agent for employment
Achievable? Yes	Achievability notes: No known constraints to achie	vability.	
ELAA category:	Not available		

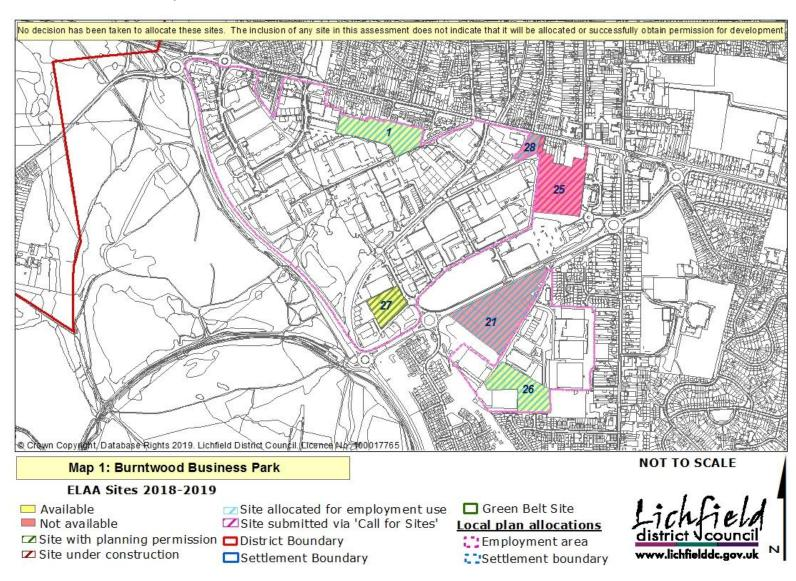
ELAA ID: 69	Location: Slade Farm, Canwell		Settlement: Other rural	Ward: Bourne Vale
SHLAA ID: 8	Planning reference: n/a	Source: Call for sites	Potential use classes:	B1/B2/B8
Site area (Ha): 14.4	Floor space (m²): 51,600	51,600 FTE jobs (estimate): - ELAA map reference (Appendix D): Map 8		Appendix D): Map 8
Suitable? No	Suitability notes: Site is out Greenfield site. Within Gree water flooding.	· ·		
Available? Yes	Availability notes: Site curr and residential uses.	ently in agricultural use. F	Promoted by landowner/	agent for employment
Achievable? Yes	Achievability notes: No known constraints to achievability.			
ELAA category:				

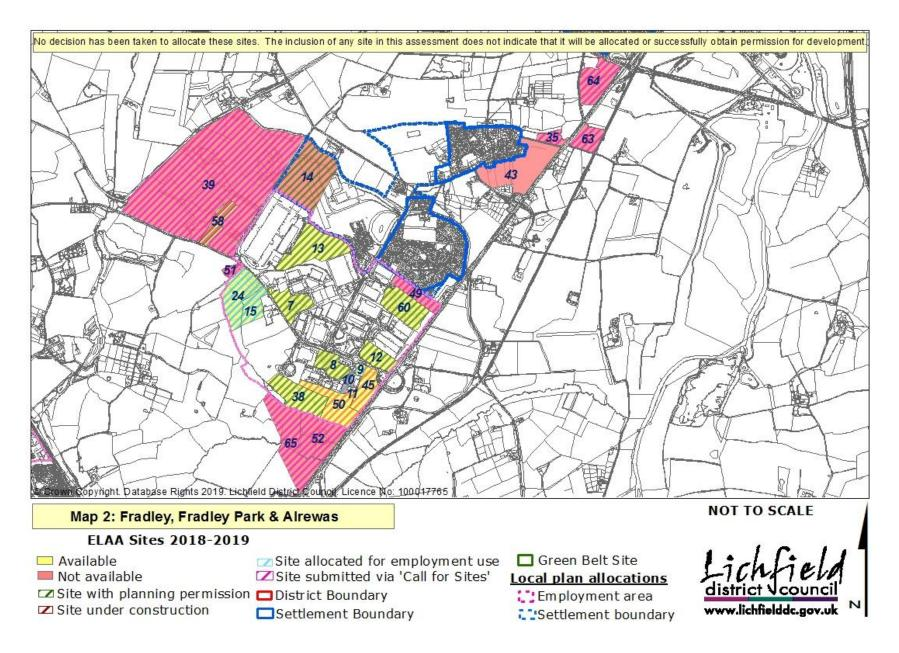
ELAA ID: 70	Location: North of Shirrall Drive, Canwell		Settlement: Other rural	Ward: Bourne Vale		
SHLAA ID: 76	Planning reference: n/a	Source: Call for sites	Potential use classes: B1/B2/B8			
Site area (Ha): 6.6	Floor space (m²): 16,720	FTE jobs (estimate): -	ELAA map reference (Appendix D): Map 9			
Suitable? No	Suitability notes: Site is outside of recognised settlement and is located within the rural area. Greenfield site. Within Green Belt. Agricultural land classification grade 3. Protected trees within site. BAS within 1km. Ground water flooding.					
Available? Yes	Availability notes: Site currently in agricultural use. Promoted by landowner/agent for employment and residential uses.					
Achievable? Yes	Achievability notes: No known constraints to achievability.					
ELAA category: Not available						

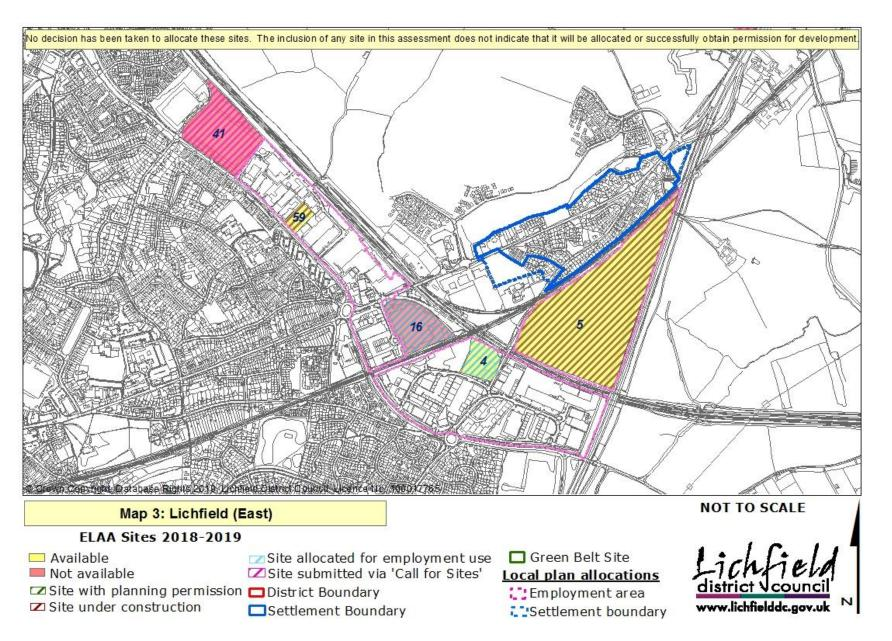
ELAA ID: 71	Location: South of Cranebrook Hill, Canwell		Settlement: Other rural	Ward: Bourne Vale		
SHLAA ID: 75	Planning reference: n/a	Source: Call for sites	Potential use classes: B1/B2/B8			
Site area (Ha): 4.8	Floor space (m²): 16,200	FTE jobs (estimate): -	ELAA map reference (Appendix D): Map 9			
Suitable? No	Suitability notes: Site is outside of recognised settlement and is located within the rural area. Greenfield site. Within Green Belt. Agricultural land classification grade 3. Protected trees within site. BAS within 1km. Ground water flooding.					
Available? Yes	Availability notes: Site currently in agricultural use. Promoted by landowner/agent for employment and residential uses.					
Achievable? Yes	Achievability notes: No known constraints to achievability.					
ELAA category: Not available						

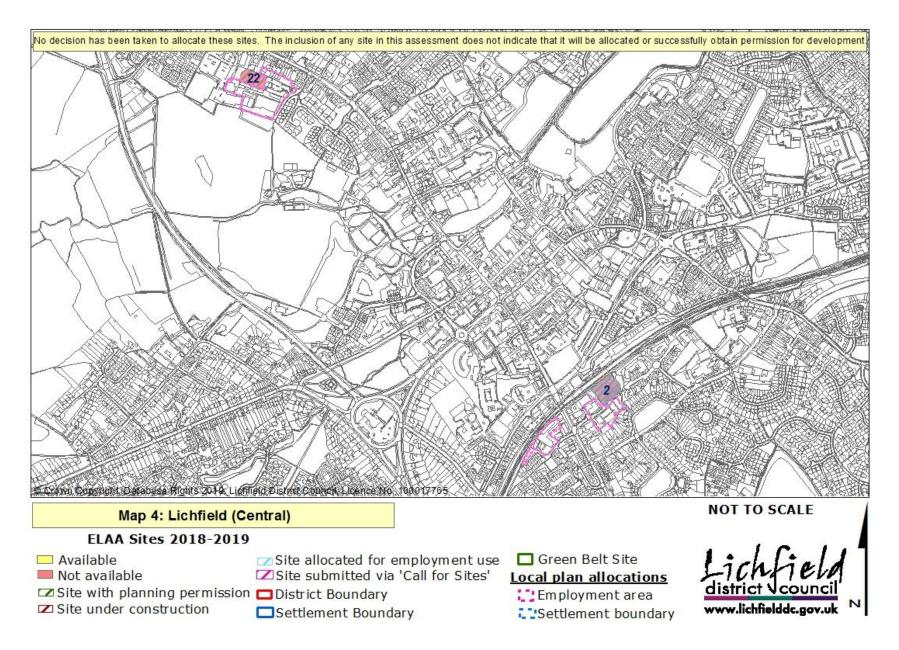
ELAA ID: 72	Location: South west of London Road, Canwell		Settlement: Other rural	Ward: Bourne Vale		
SHLAA ID: 384	Planning reference: n/a	Source: Call for sites	Potential use classes: B1/B2/B8			
Site area (Ha): 0.7	Floor space (m²): 2473	FTE jobs (estimate): -	ELAA map reference (Appendix D): Map 9			
Suitable? No	Suitability notes: Site is outside of recognised settlement and is located within the rural area. Greenfield site. Within Green Belt. Agricultural land classification grade 3. Protected trees within site. BAS within 1km. Ground water flooding.					
Available? Yes	Availability notes: Site currently in agricultural use. Promoted by landowner/agent for employment and residential uses.					
Achievable? Yes	Achievability notes: No known constraints to achievability.					
ELAA category: Not available						

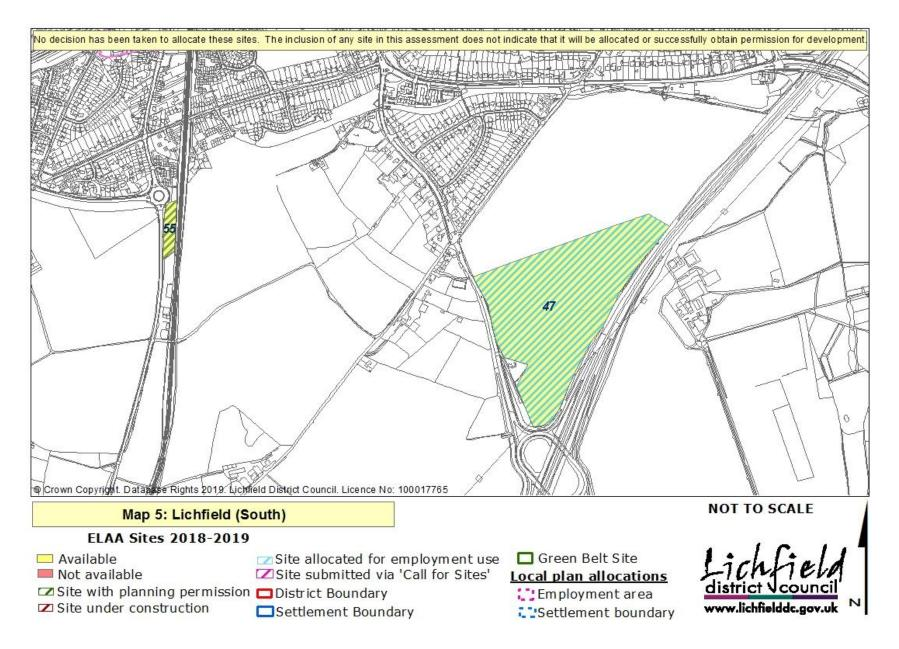
Appendix D: Assessment maps

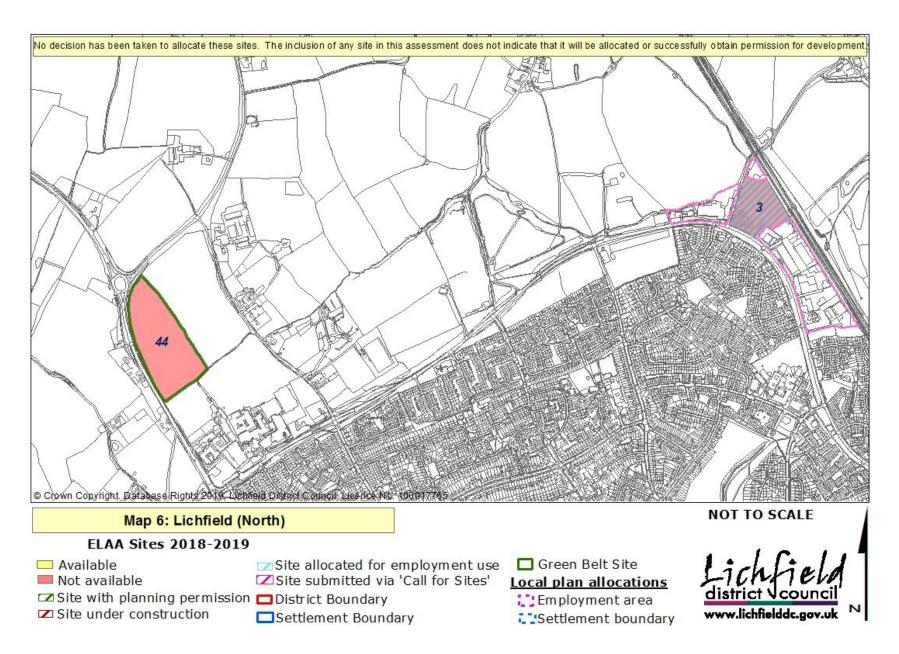


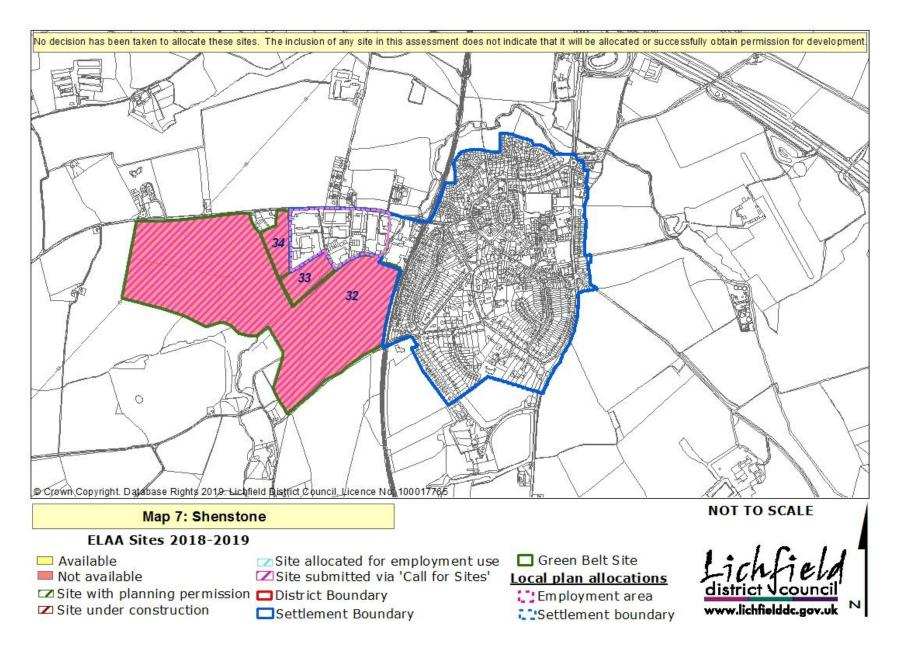


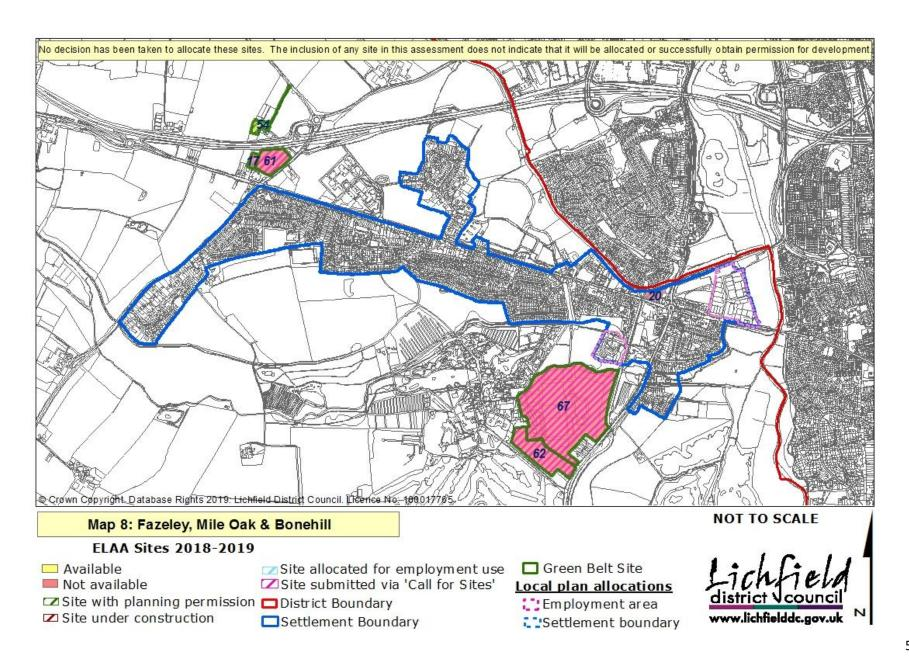


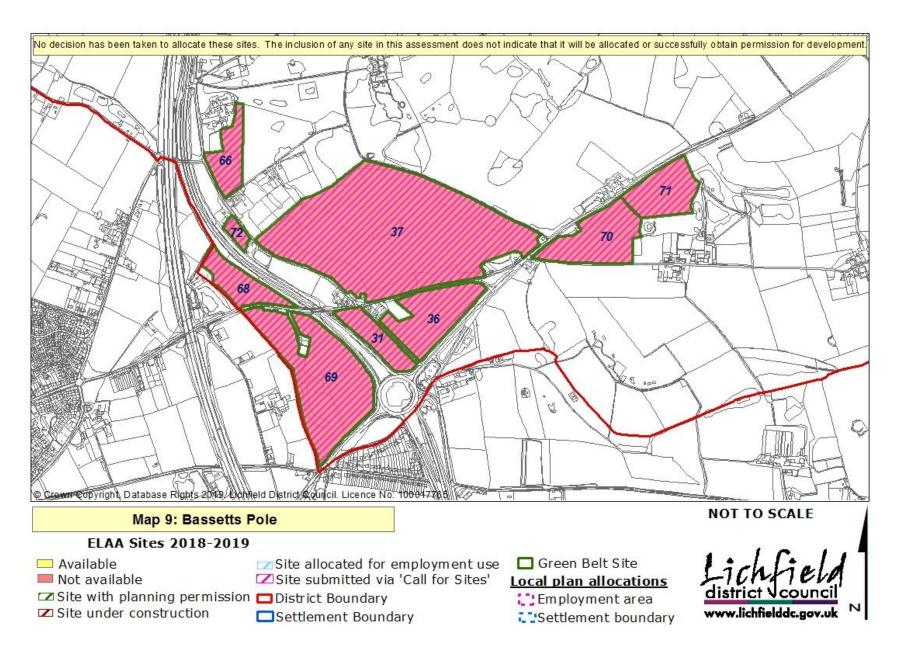


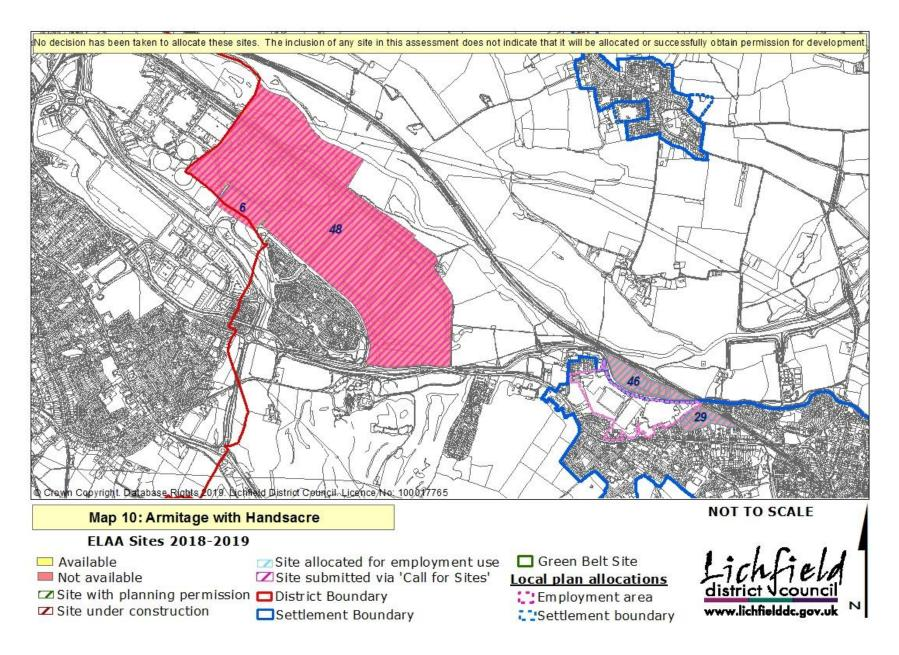


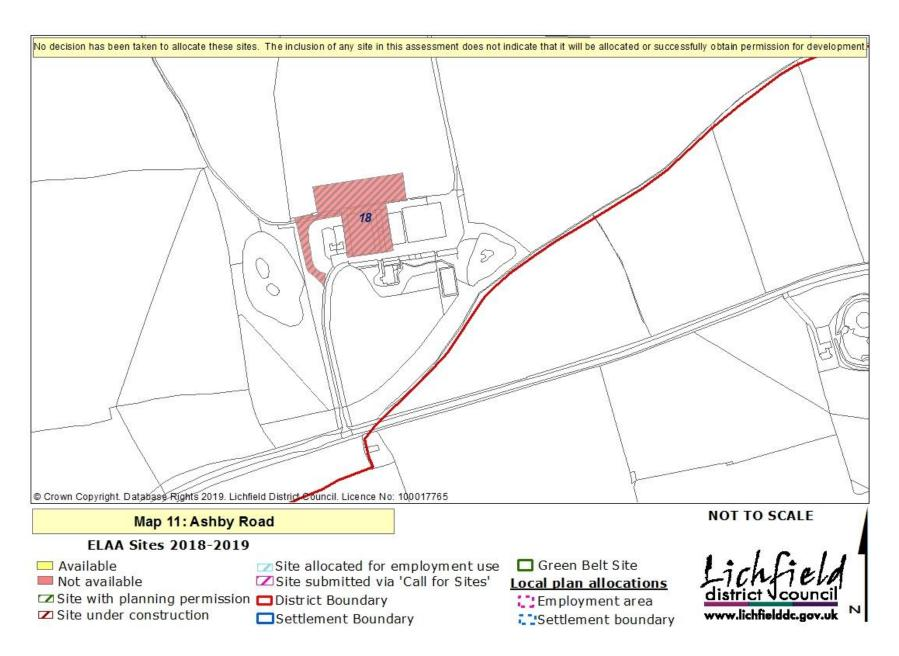


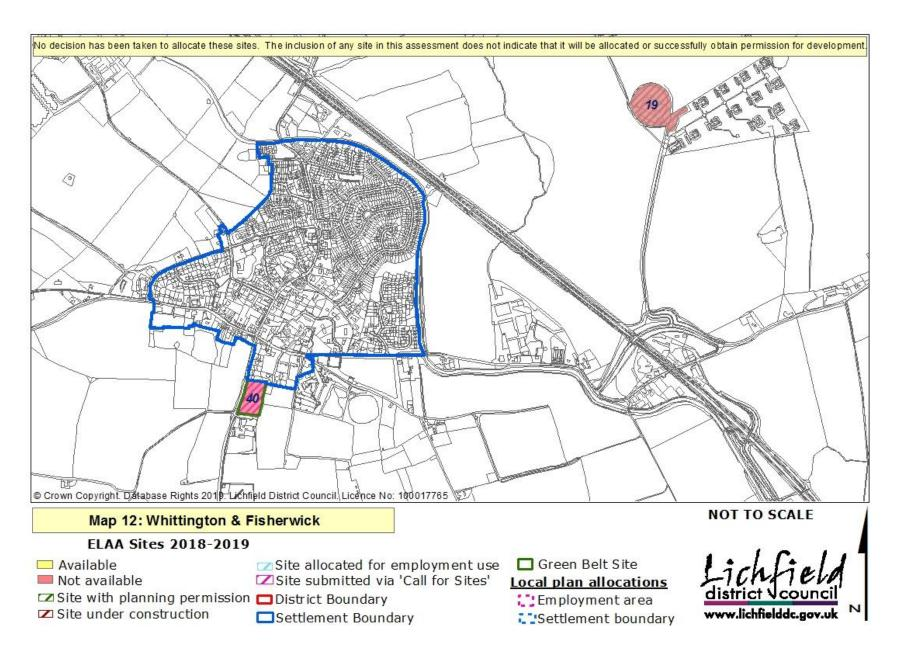


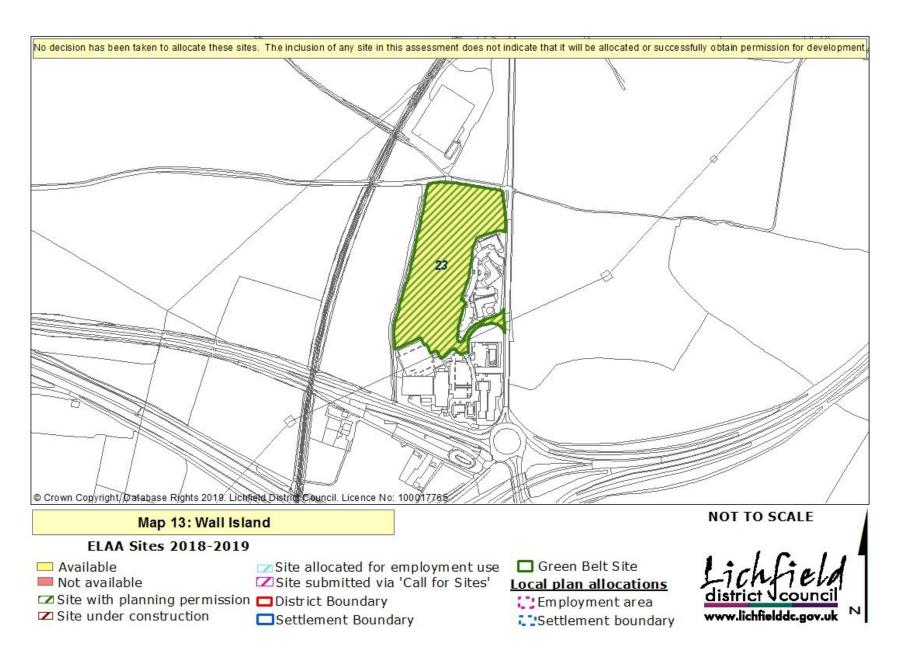


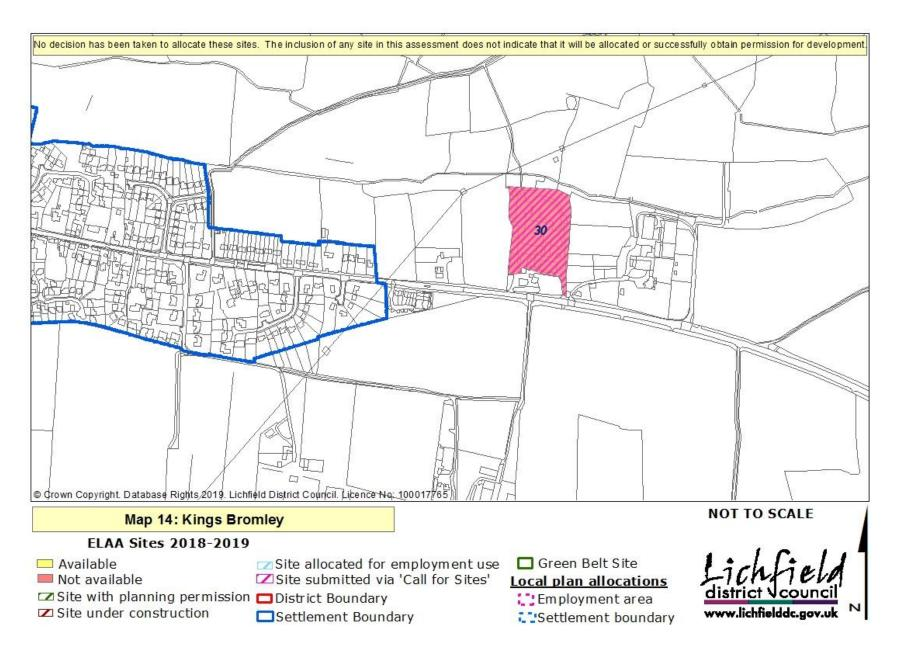


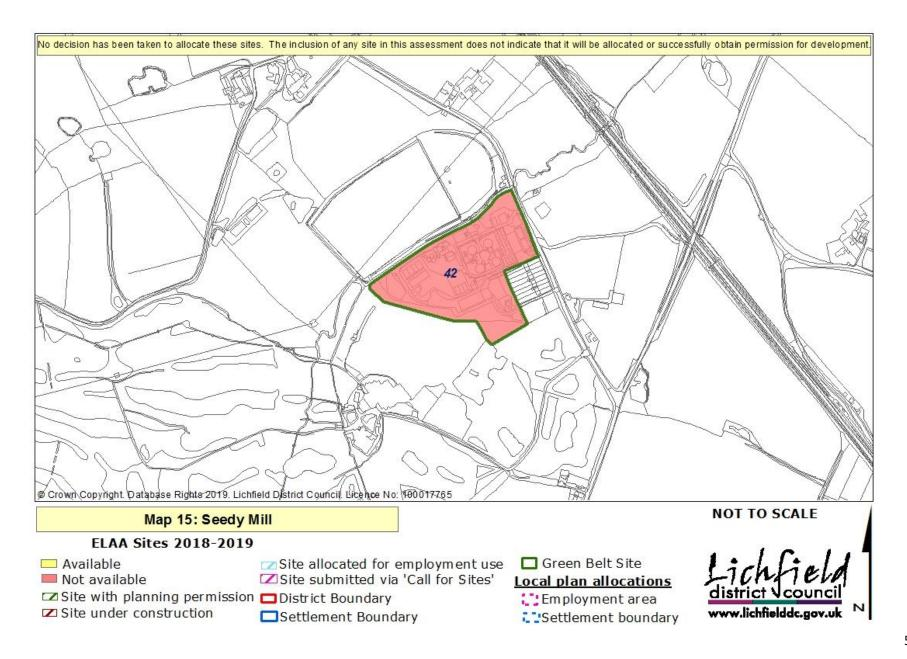


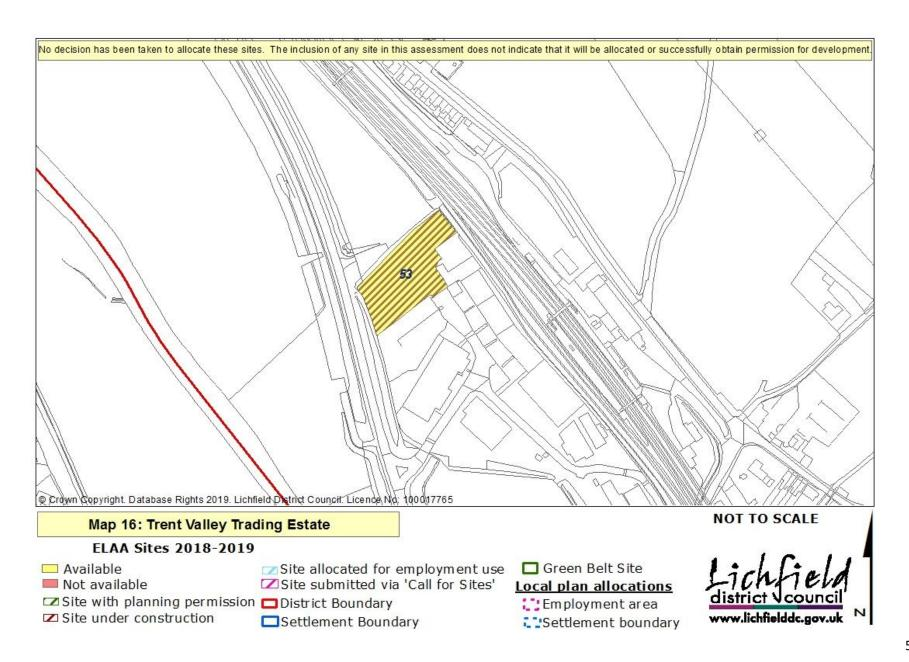


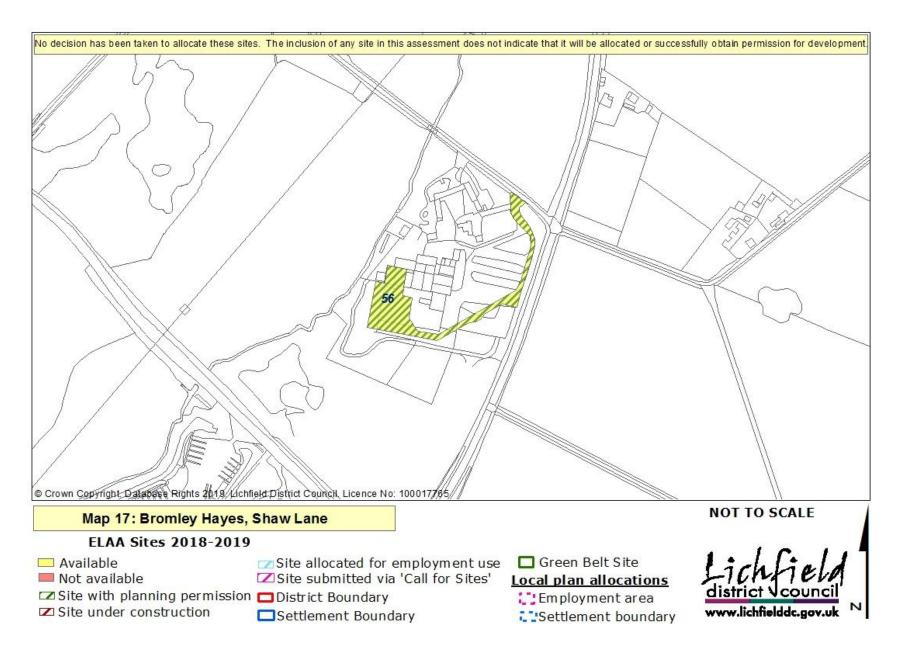


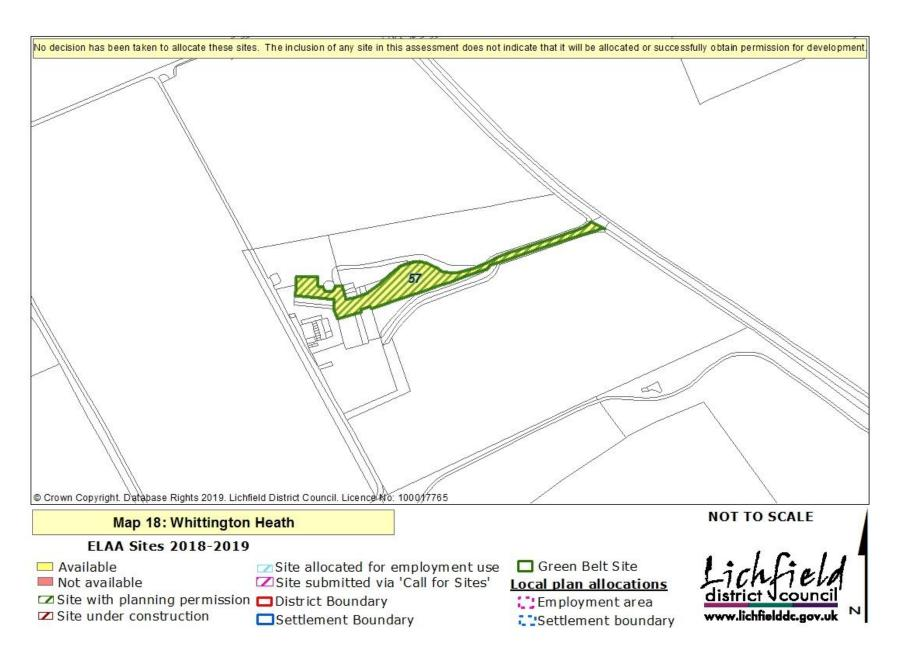












This page is intentionally blank

