# LICHFIELD DISTRICT



# LOCAL PLAN 2008-2029 **POLICIES MAPS**

Lichfield district Scouncil www.lichfielddc.gov.uk

## LICHFIELD DISTRICT LOCAL PLAN POLICIES MAPS

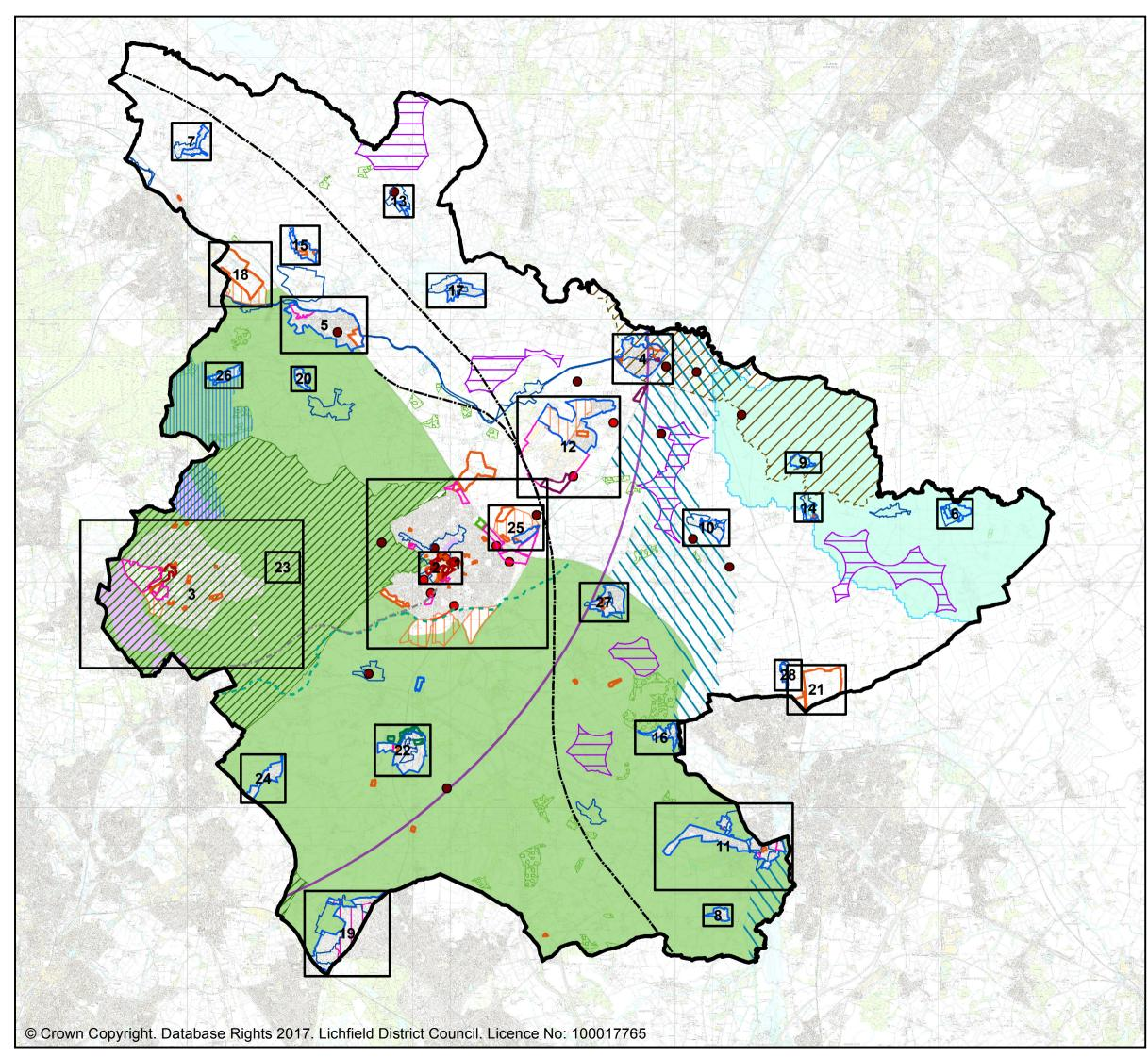
- Lichfield District Local Plan Policies Map
- Inset 1 Lichfield
- Inset 2 Lichfield City Centre
- Inset 3 Burntwood
- Inset 4 Alrewas
- **Inset 5** Armitage with Handsacre
- **Inset 6** Clifton Campville
- Inset 7 Colton
- Inset 8 Drayton Bassett
- **Inset 9** Edingale

Inset 10 Elford

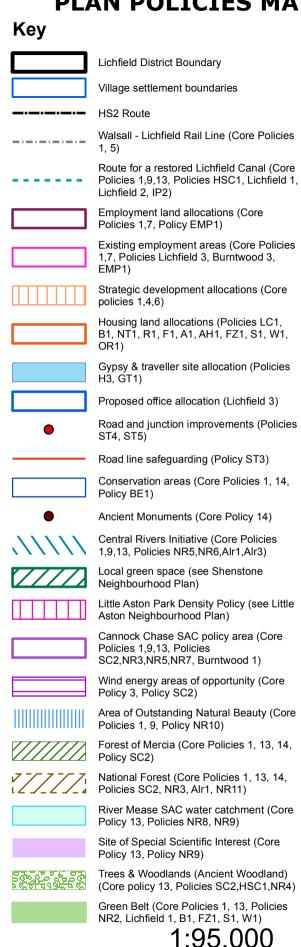
- **Inset 11** Fazeley, Mile Oak & Bonehill
- **Inset 12** Fradley
- Inset 13 Hamstall Ridware
- Inset 14 Harlaston
- **Inset 15** Hill Ridware
- Inset 16 Hopwas
- **Inset 17** Kings Bromley
- **Inset 18** East of Rugeley
- Inset 19 Little Aston
- Inset 20 Longdon
- Inset 21 North of Tamworth
- **Inset 22** Shenstone
- Inset 23 St Matthews
- Inset 24 Stonnall
- **Inset 25** Streethay
- **Inset 26** Upper Longdon
- **Inset 27** Whittington
- Inset 28 Wigginton

district Vcounci

www.lichfielddc.gov.uk

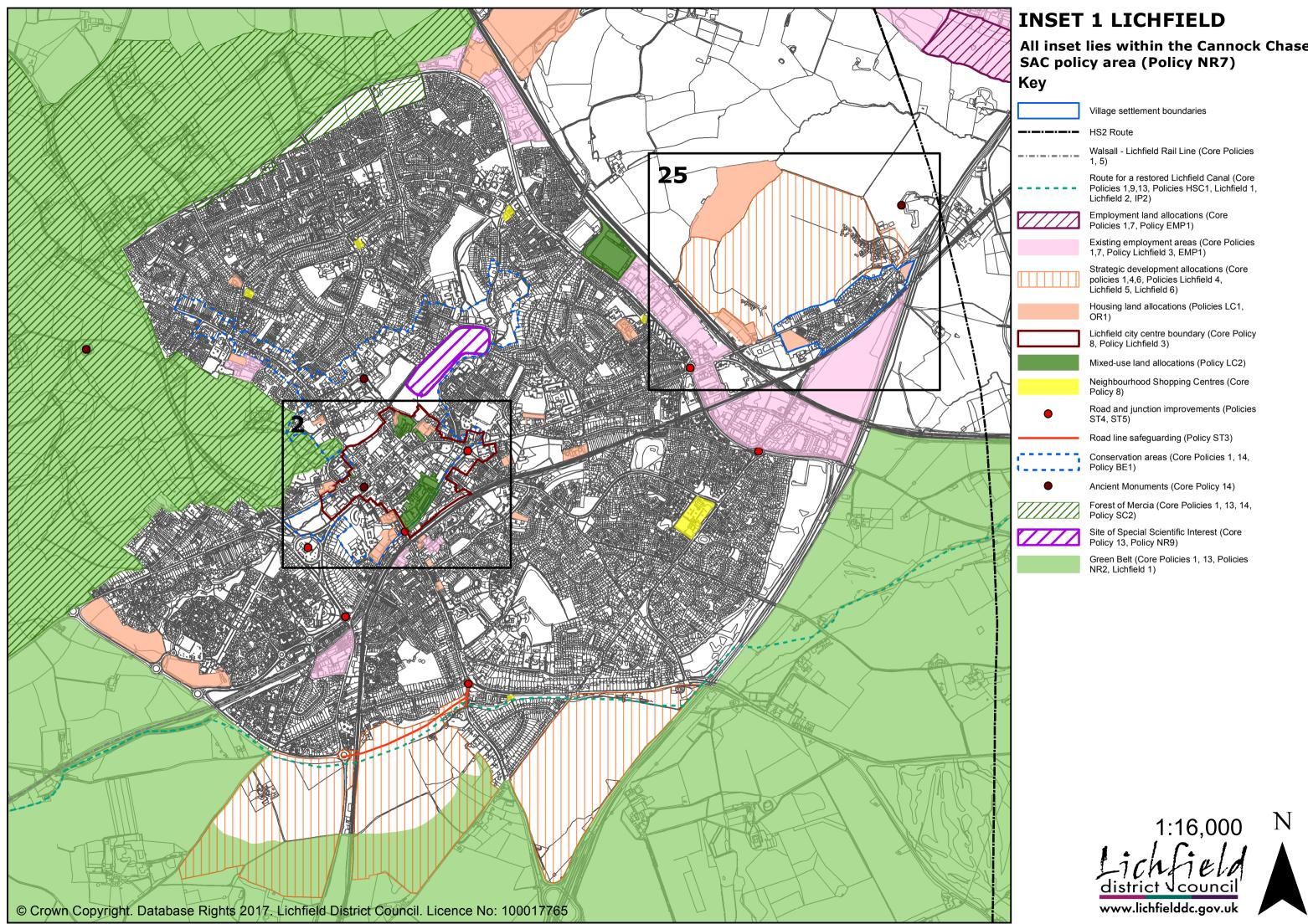


# LICHFIELD DISTRICT LOCAL PLAN POLICIES MAP



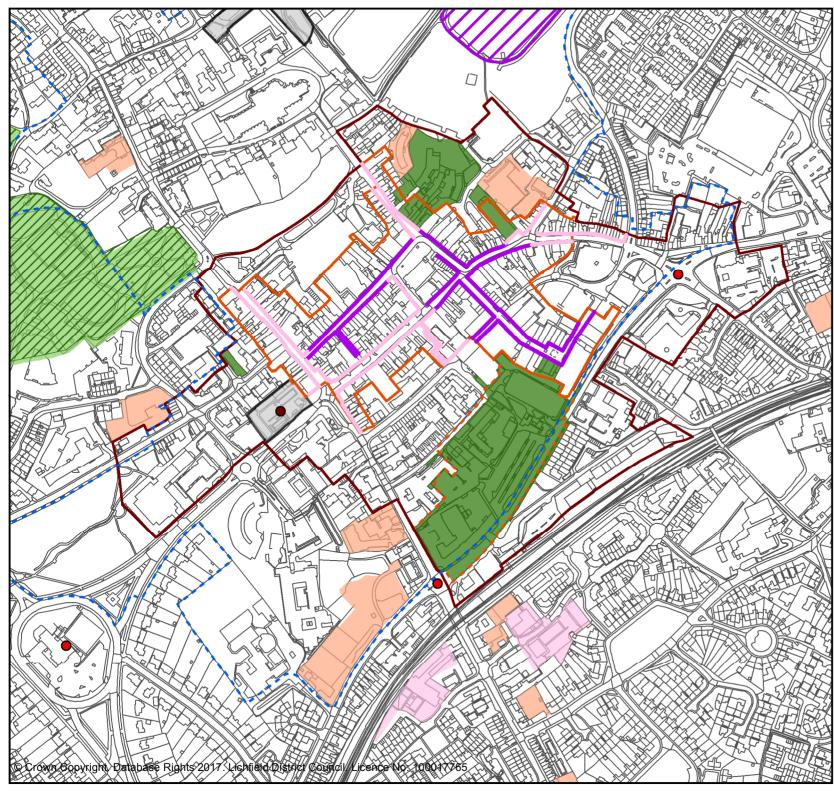


district Vcouncil www.lichfielddc.gov.uk



All inset lies within the Cannock Chase






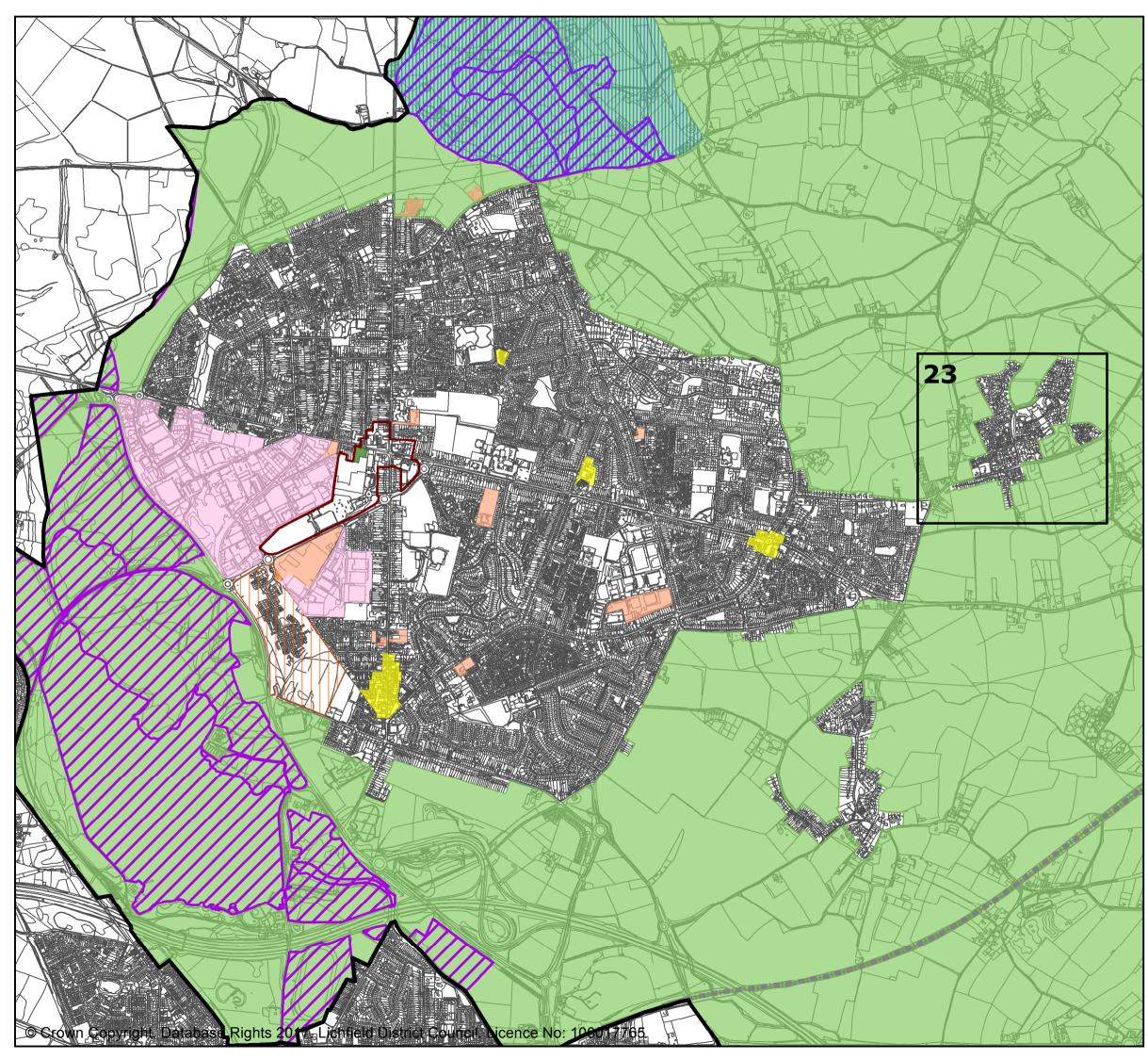
#### INSET 2 LICHFIELD CITY CENTRE

# All inset lies within the Cannock Chase SAC policy area (Policy NR7)

#### Key







# **INSET 3 BURNTWOOD**

All inset lies within the Cannock Chase SAC policy area (Policy NR7) & Forest of Mercia (Core Policies 1, 13, 14, Policy SC2)

#### Key





Lichfield District Boundary

Walsall - Lichfield Rail Line (Core Policies 1, 5)

Town centre boundary (Core Policy 8, Policy Burntwood 3)

Employment land allocations (Core Policies 1,7, Policy EMP1)

Existing employment areas (Core Policies 1,7, Policy Burntwood 3, EMP1)

Strategic development allocations (Core policies 1,4,6, Policies Burntwood 4, Burntwood 5)

Housing land allocations (Policy B1)

Mixed-use land allocations (Policy B2)

Neighbourhood Shopping Centres (Core Policy 8)

Ancient Monuments (Core Policy 14)

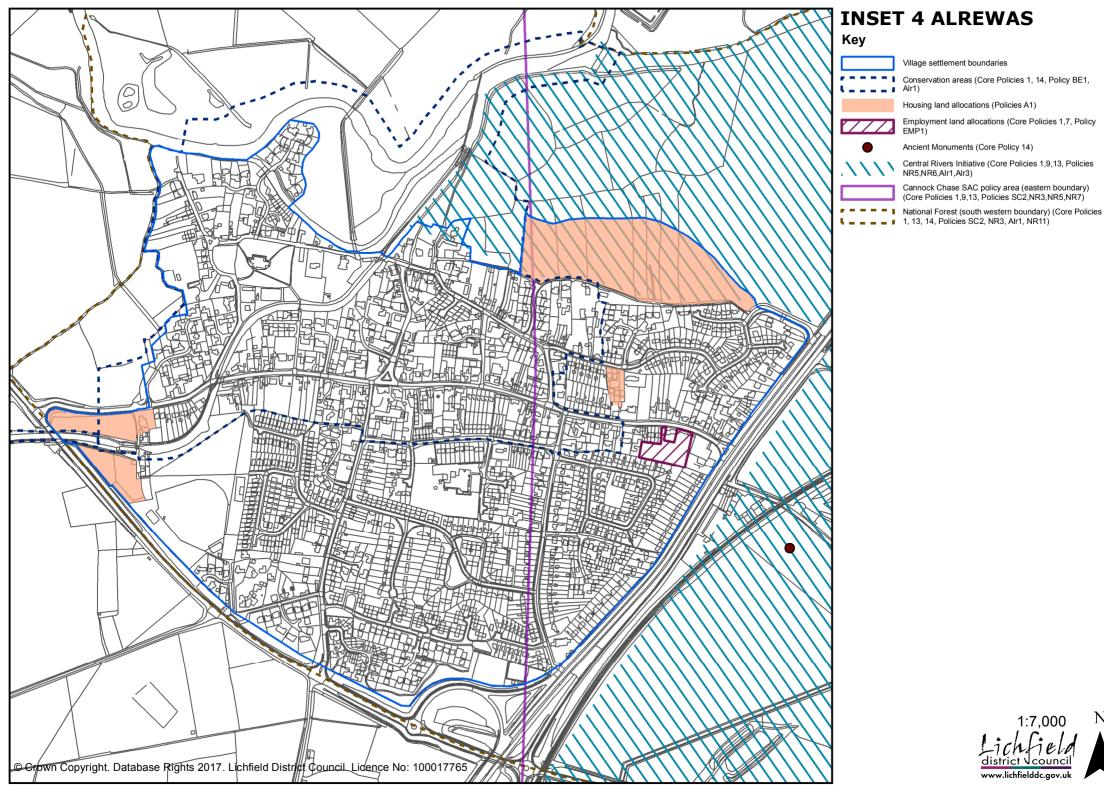
Area of Outstanding Natural Beauty (Core Policies 1, 9, Policy NR10)

Site of Special Scientific Interest (Core Policy 13, Policy NR9)

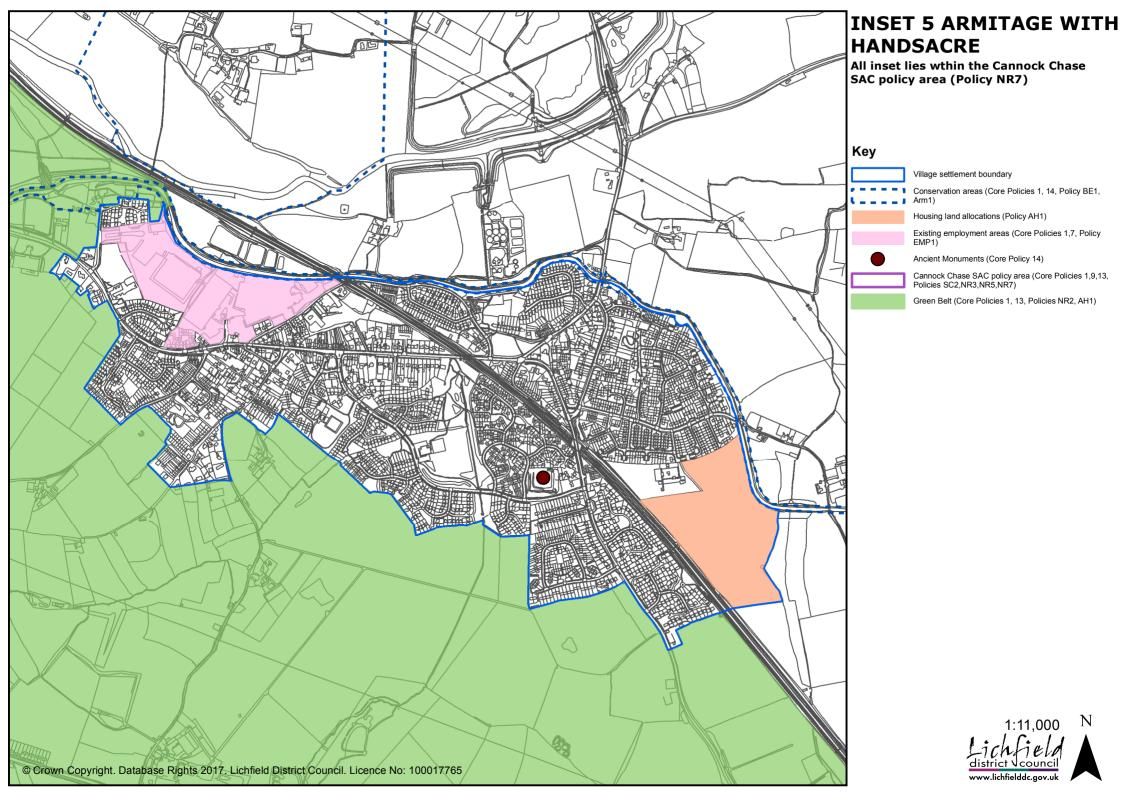
Green Belt (Core Policies 1, 13, Policies NR2, Burntwood 1)

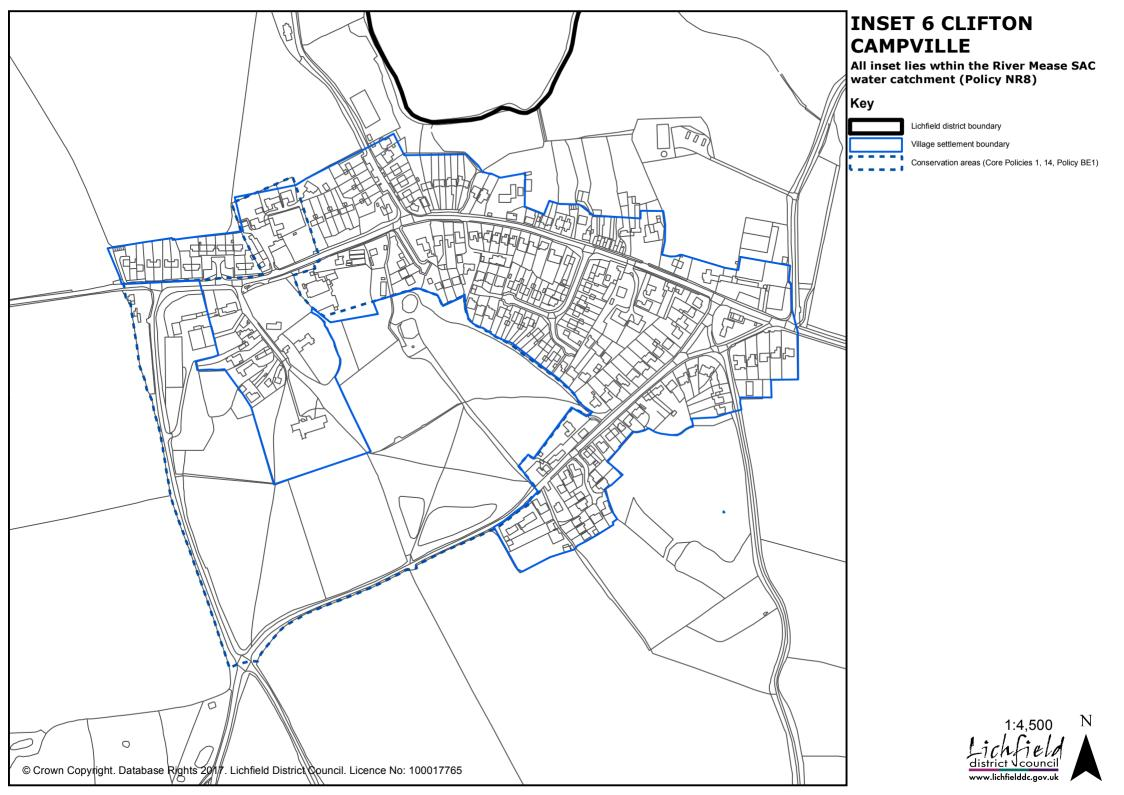


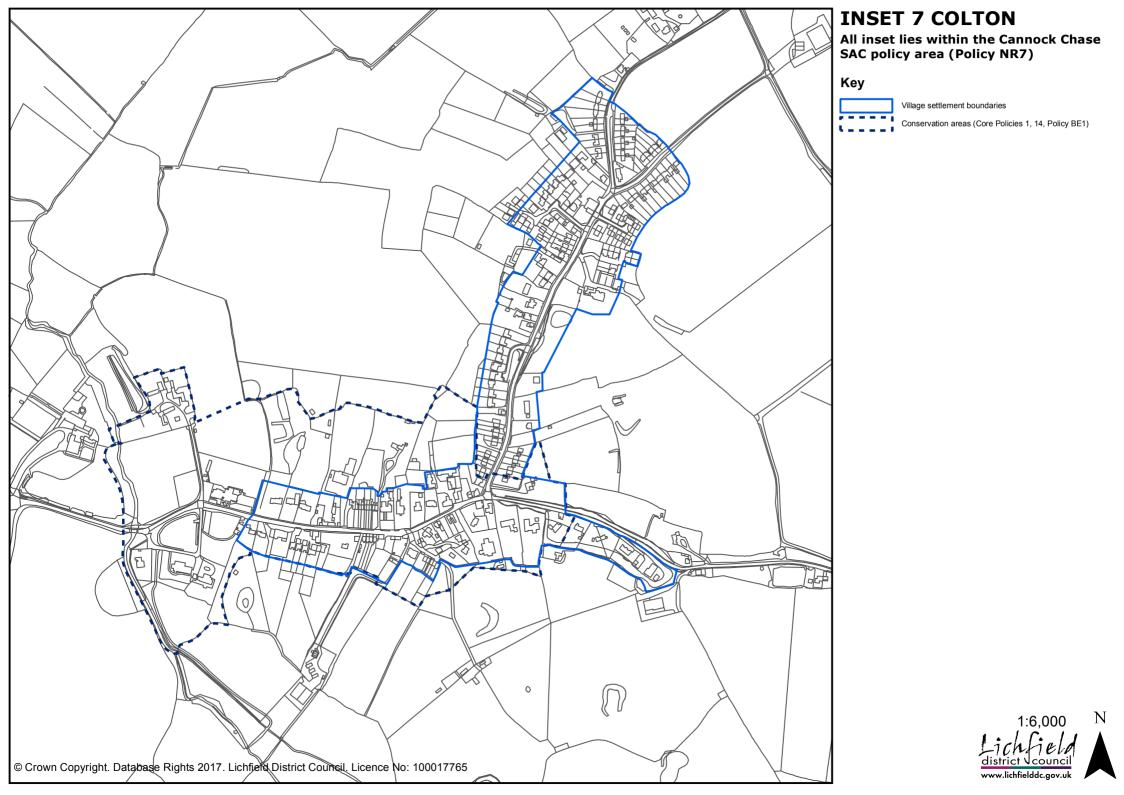


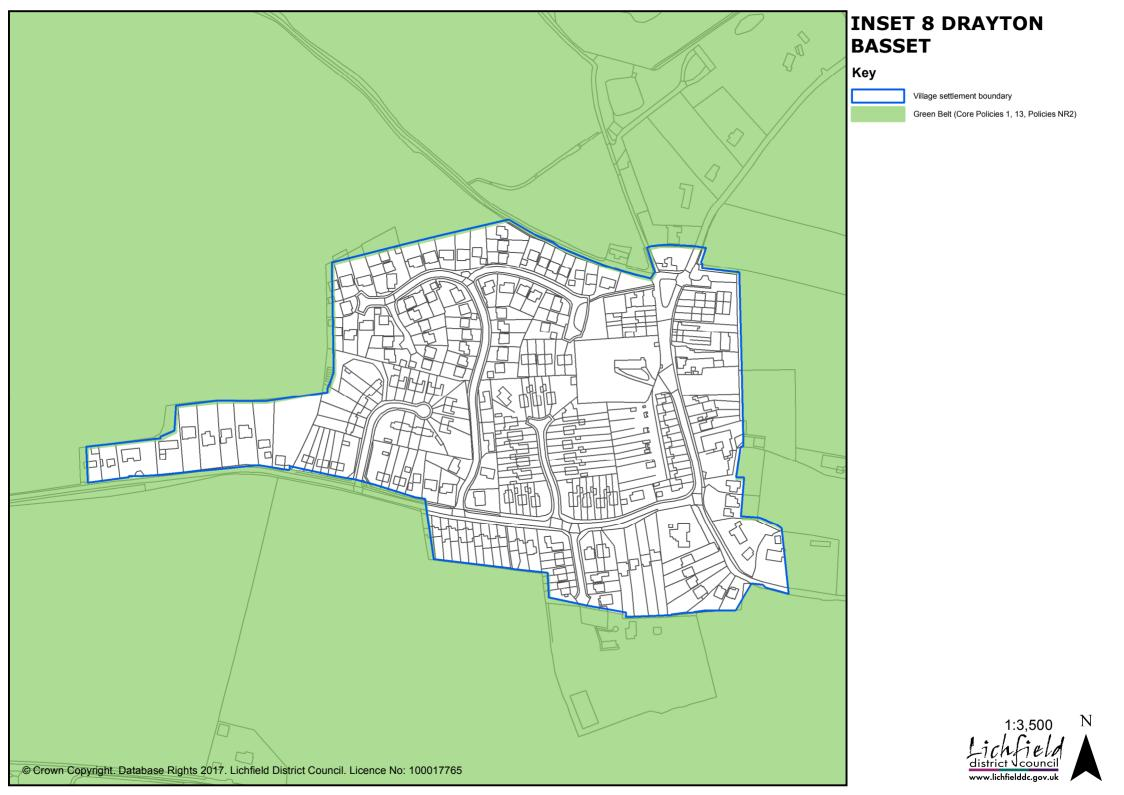


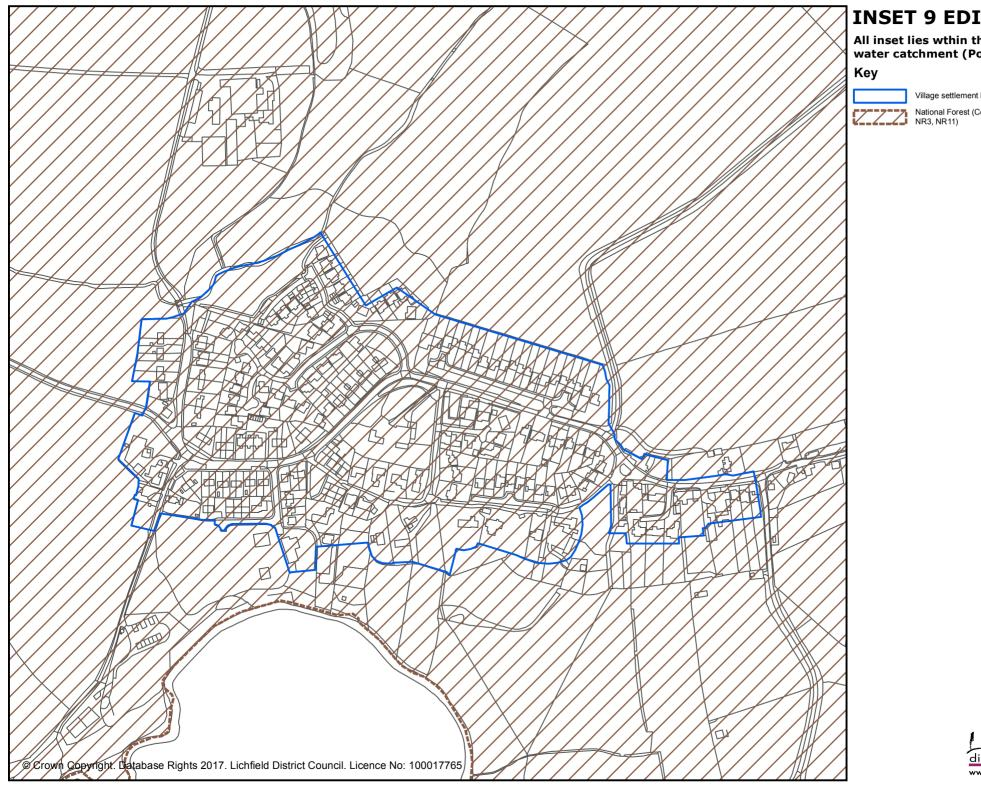
Ν











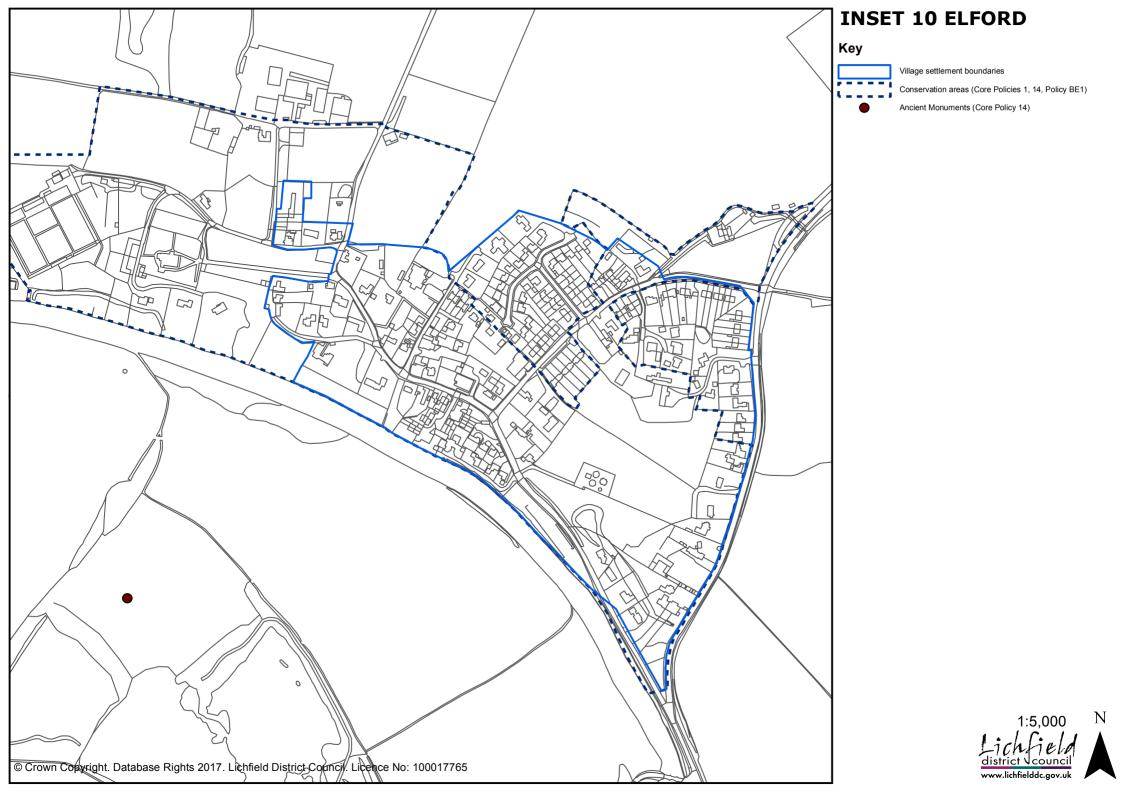
#### **INSET 9 EDINGALE**

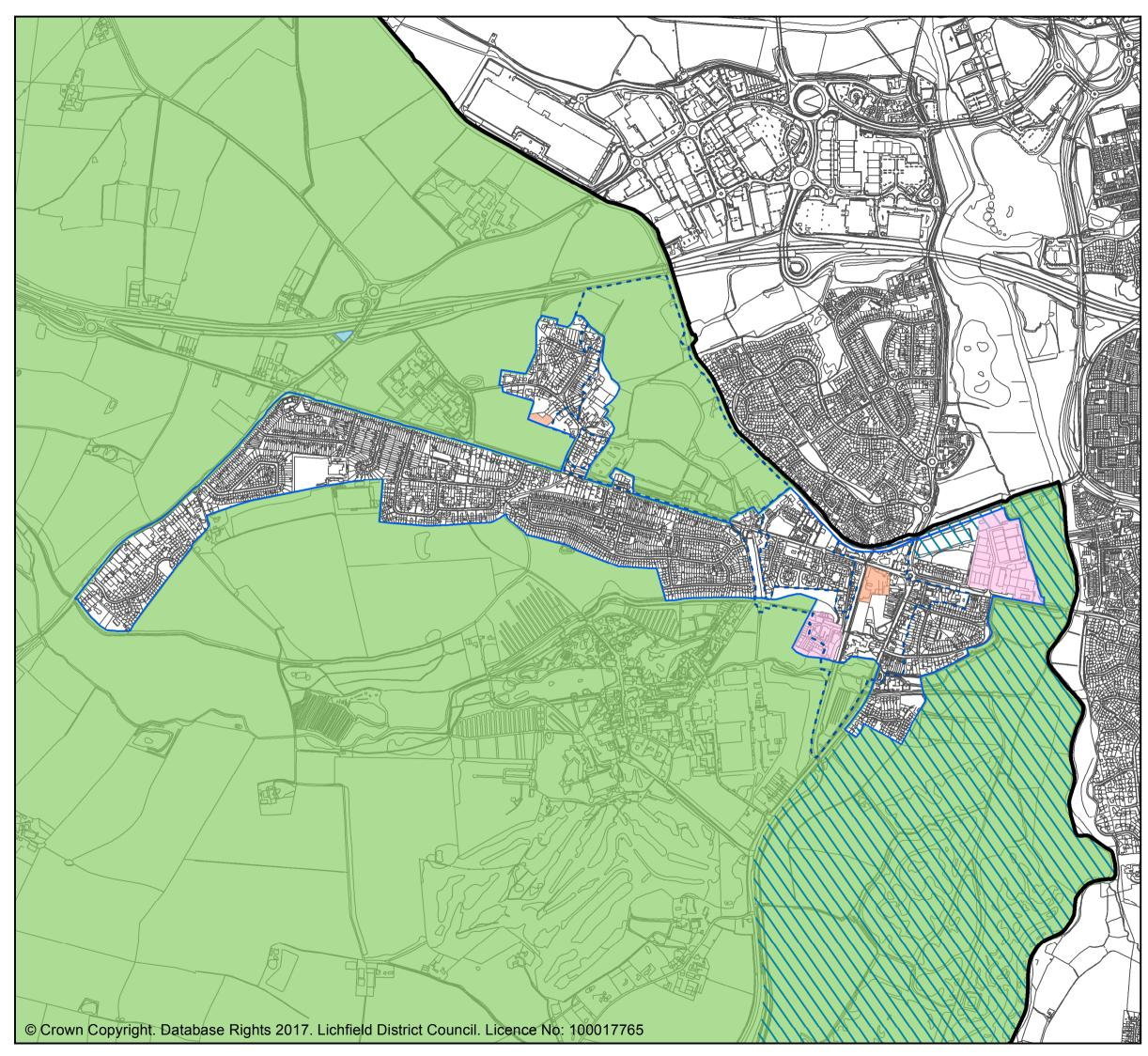
All inset lies wthin the River Mease SAC water catchment (Policy NR8)

Village settlement boundary

National Forest (Core Policies 1, 13, 14, Policies SC2, NR3, NR11)








# INSET 11 FAZELEY, MILE OAK & BONEHILL

#### Key



Lichfield District Boundary

Village settlement boundaries

Conservation areas (Core Policies 1, 14, Policy BE1)

Housing land allocations (Policy FZ1)

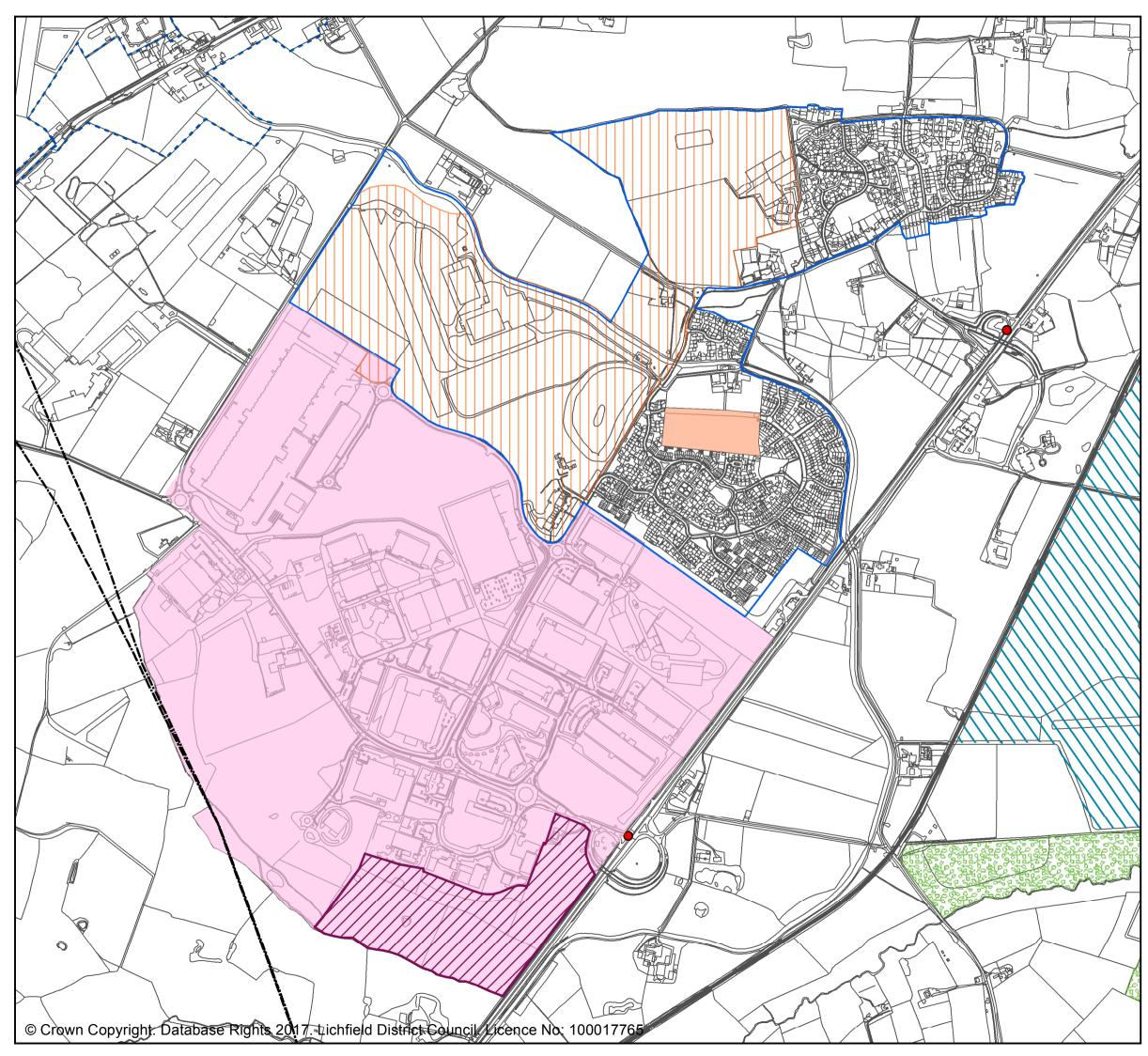
Existing employment areas (Core Policies 1,7, Policy EMP1)

Gypsy & traveller site allocation (Policies H3, GT1)

Central Rivers Initiative (Core Policies 1,9,13, Policies NR5,NR6)







# **INSET 12 FRADLEY**

All inset lies within the Cannock Chase SAC policy area (Policy NR7)

#### Key







Village settlement boundaries

HS2 Route

Employment land allocations (Core Policies 1,7, Policy EMP1)

Strategic development allocations (Core policies 1,4,6, Policy Frad4)

Housing land allocations (Policy F1)

Existing employment areas (Core Policies 1,7, Policy EMP1)

Gypsy & traveller site allocation (Policies H3, GT1)

Road and junction improvements (Policy ST5)

Conservation areas (Core Policies 1, 14, Policy BE1)

Central Rivers Initiative (Core Policies 1,9,13, Policies NR5,NR6)

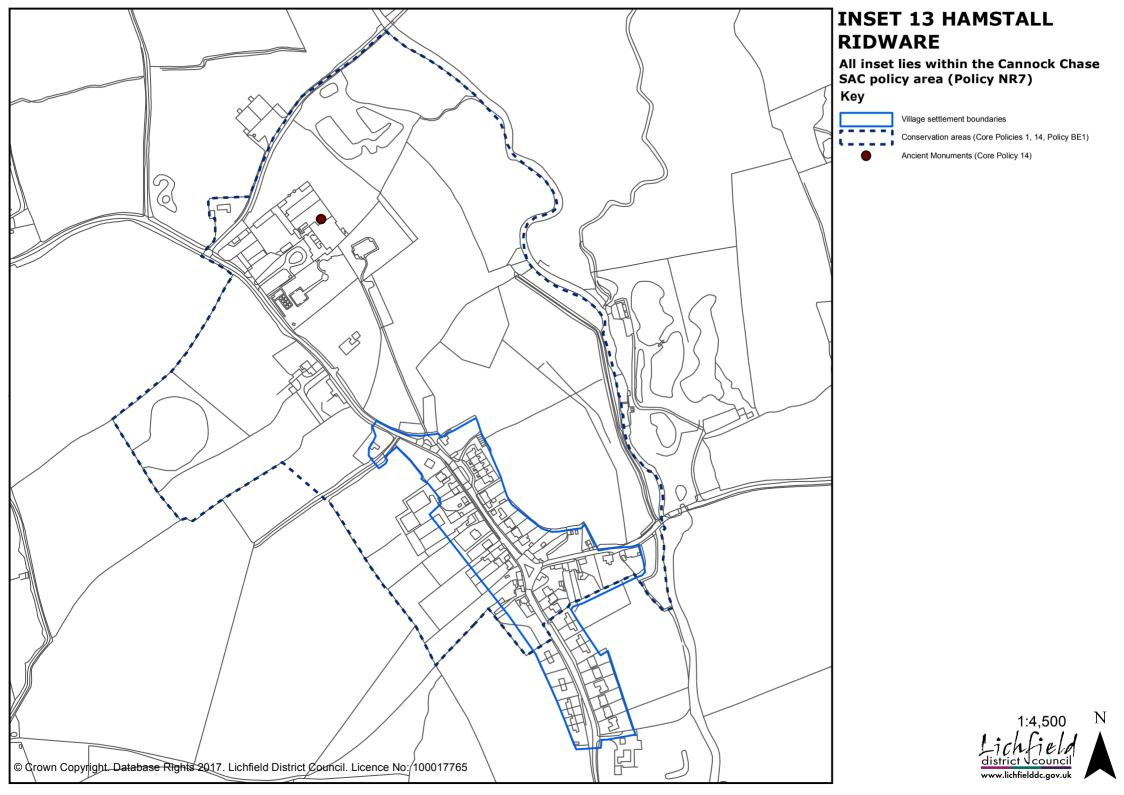
Trees & Woodlands (Ancient Woodland) (Core policy 13, Policies SC2,HSC1,NR4)

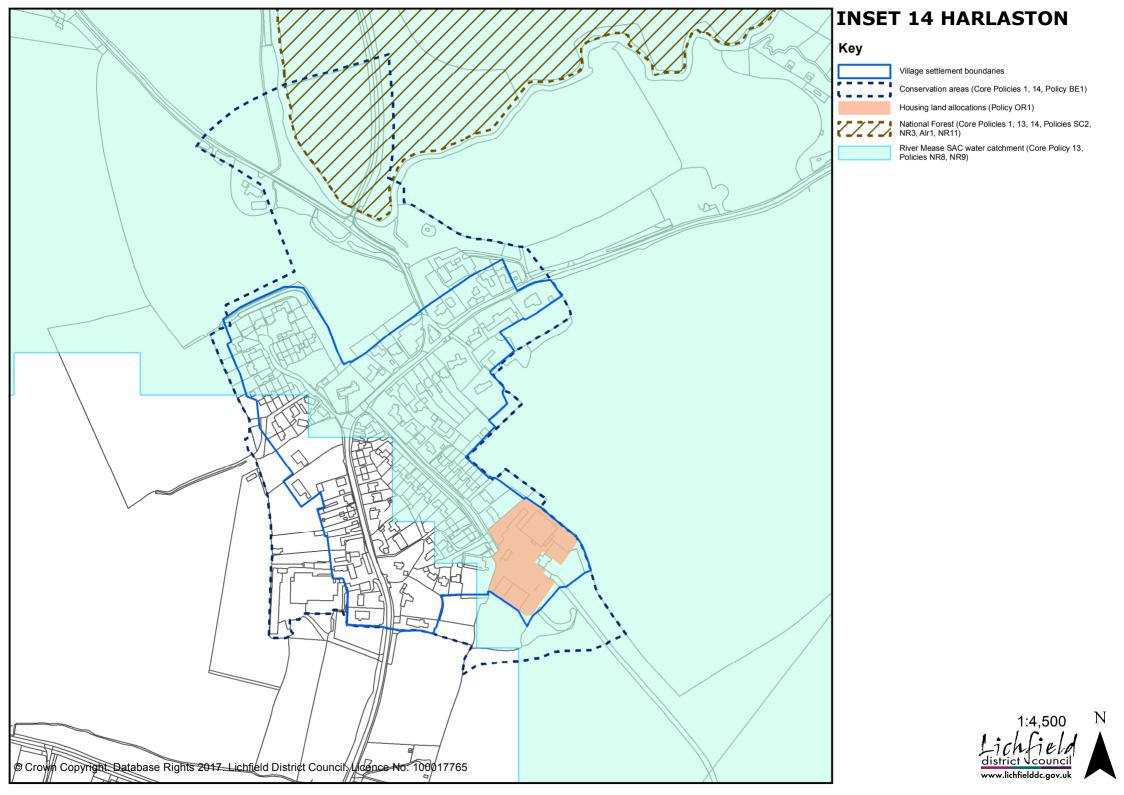


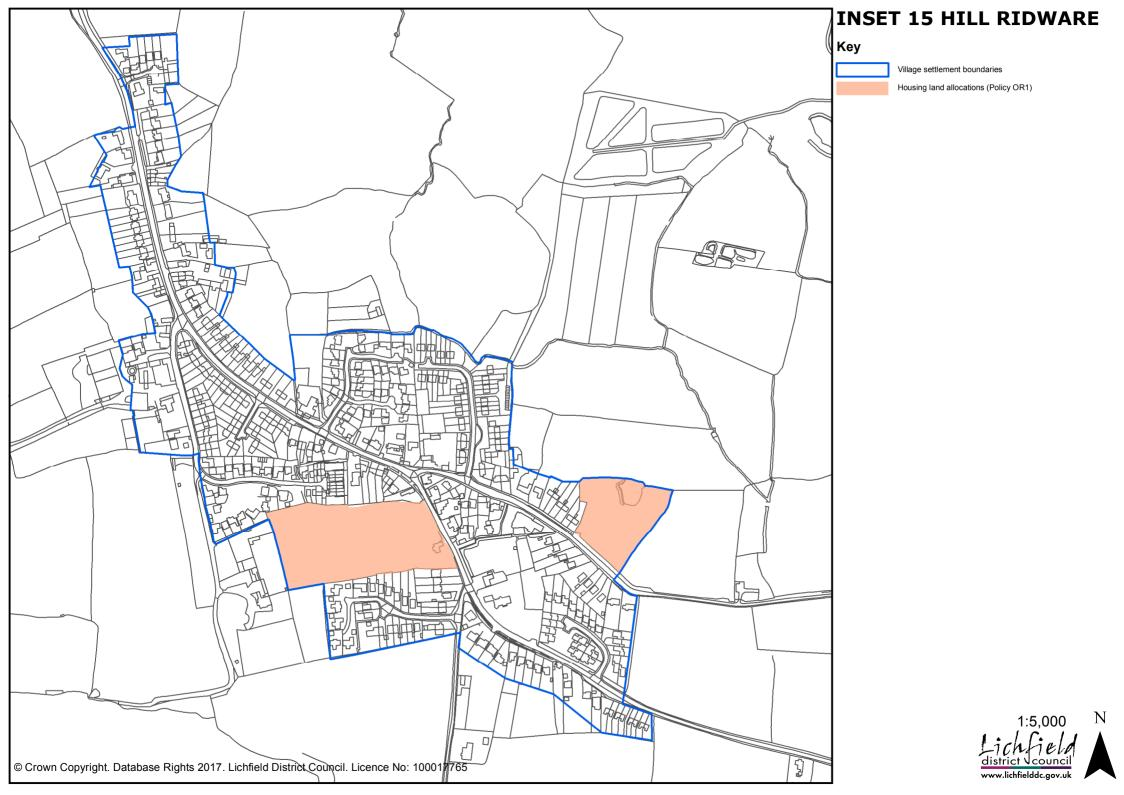


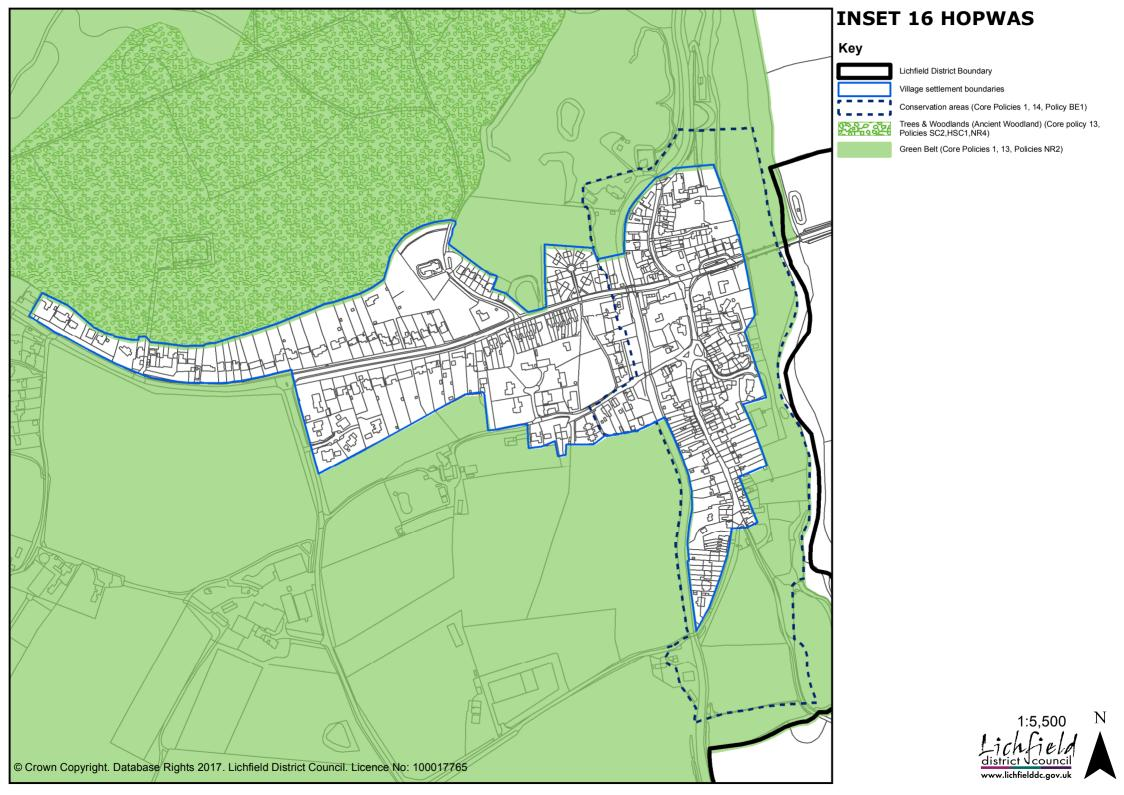
E CARGE

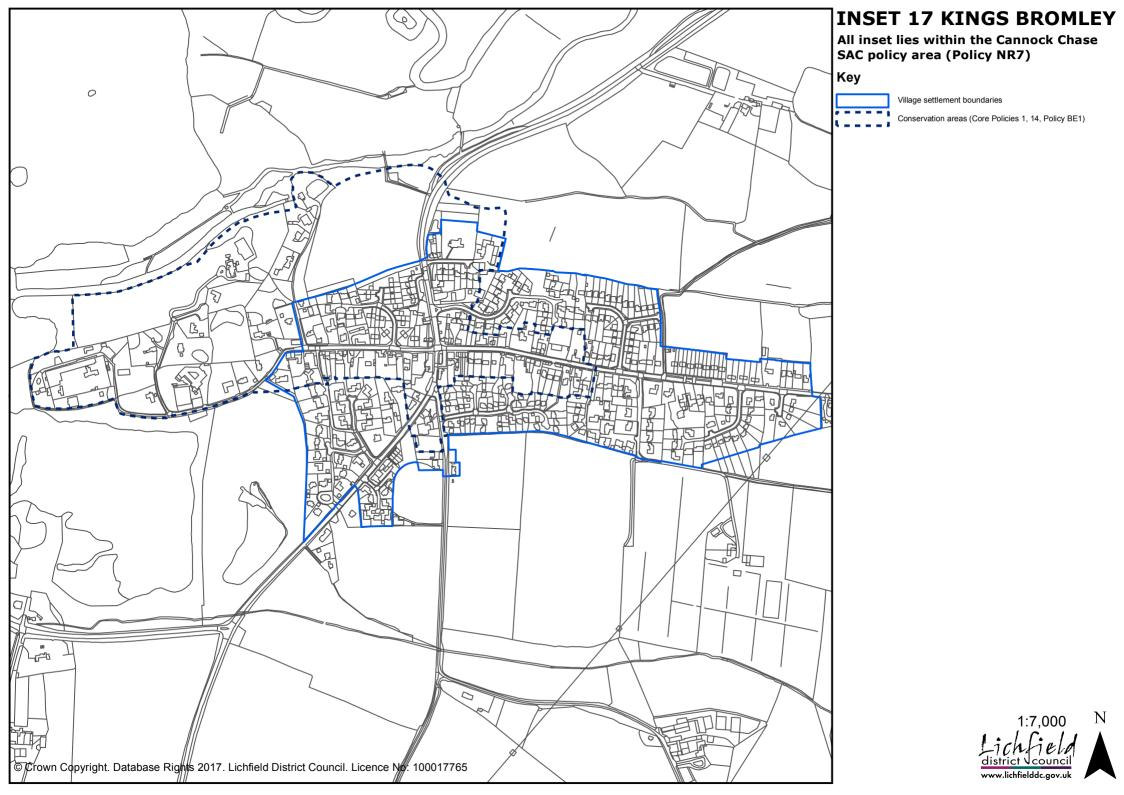
/////

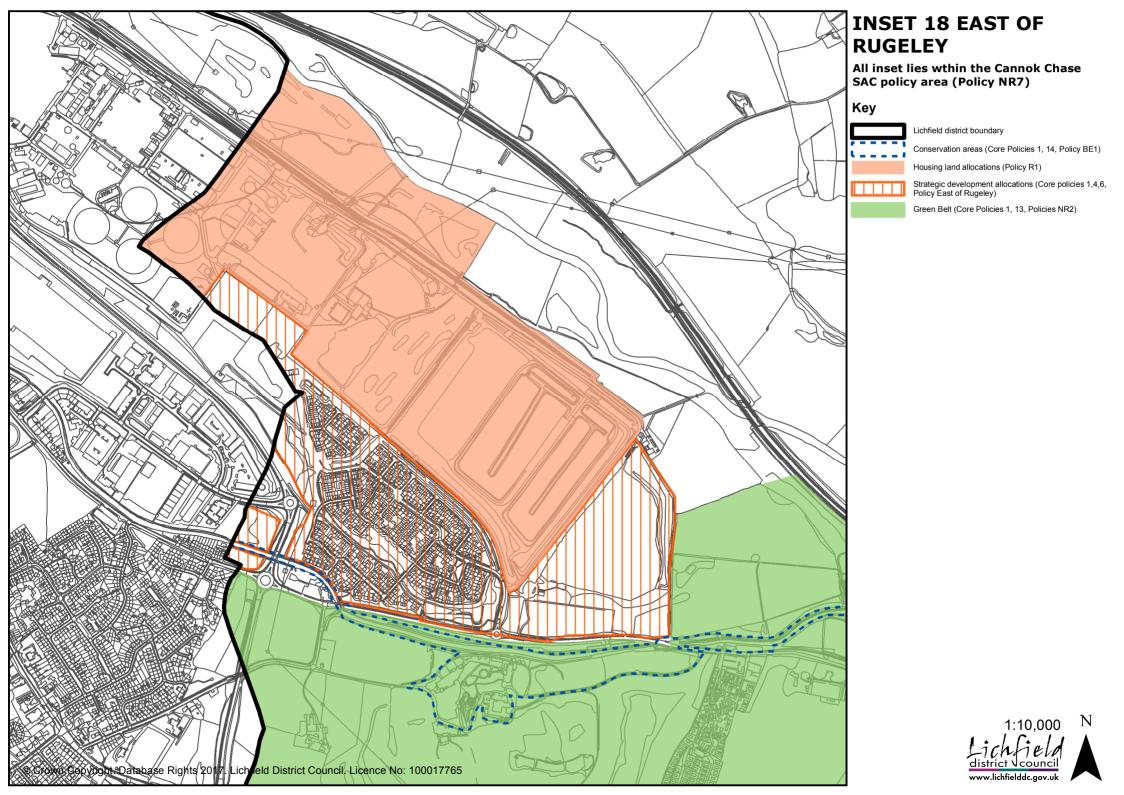


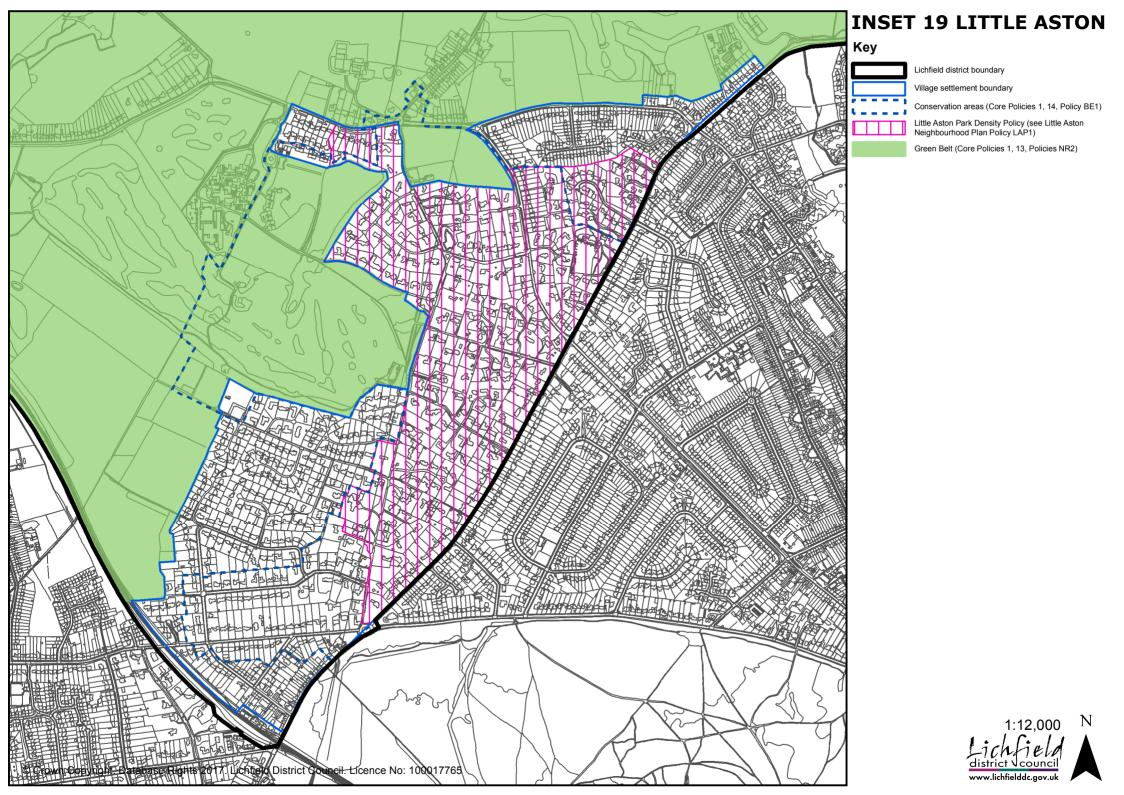


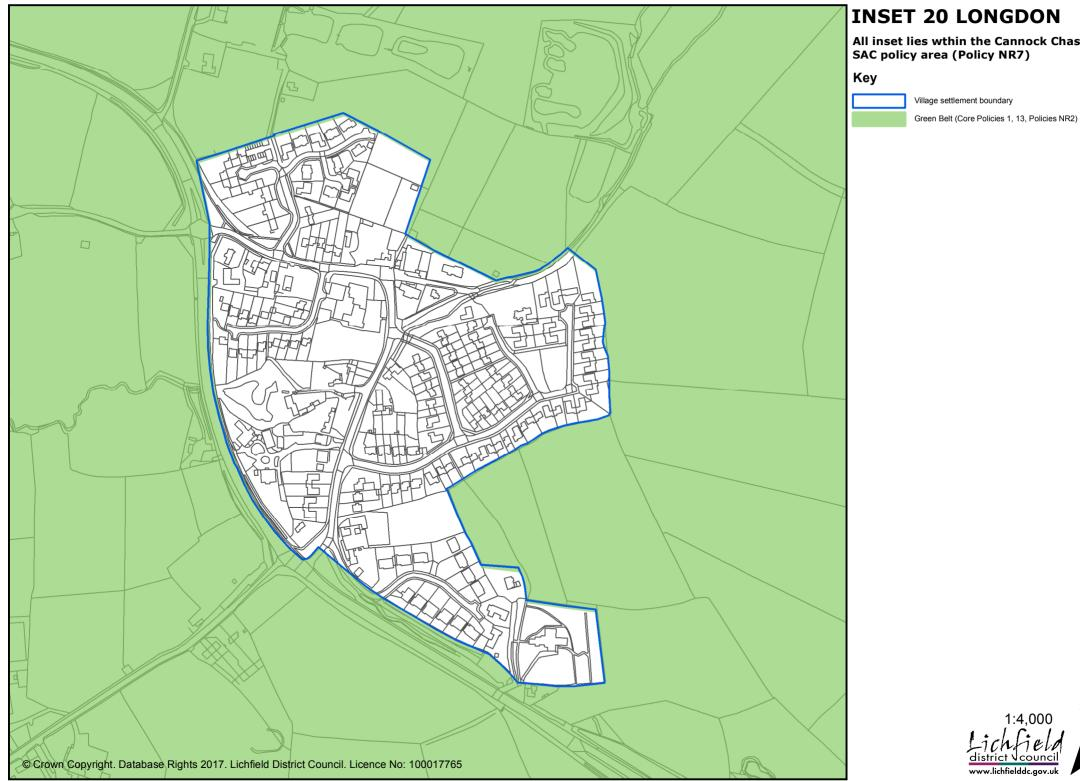








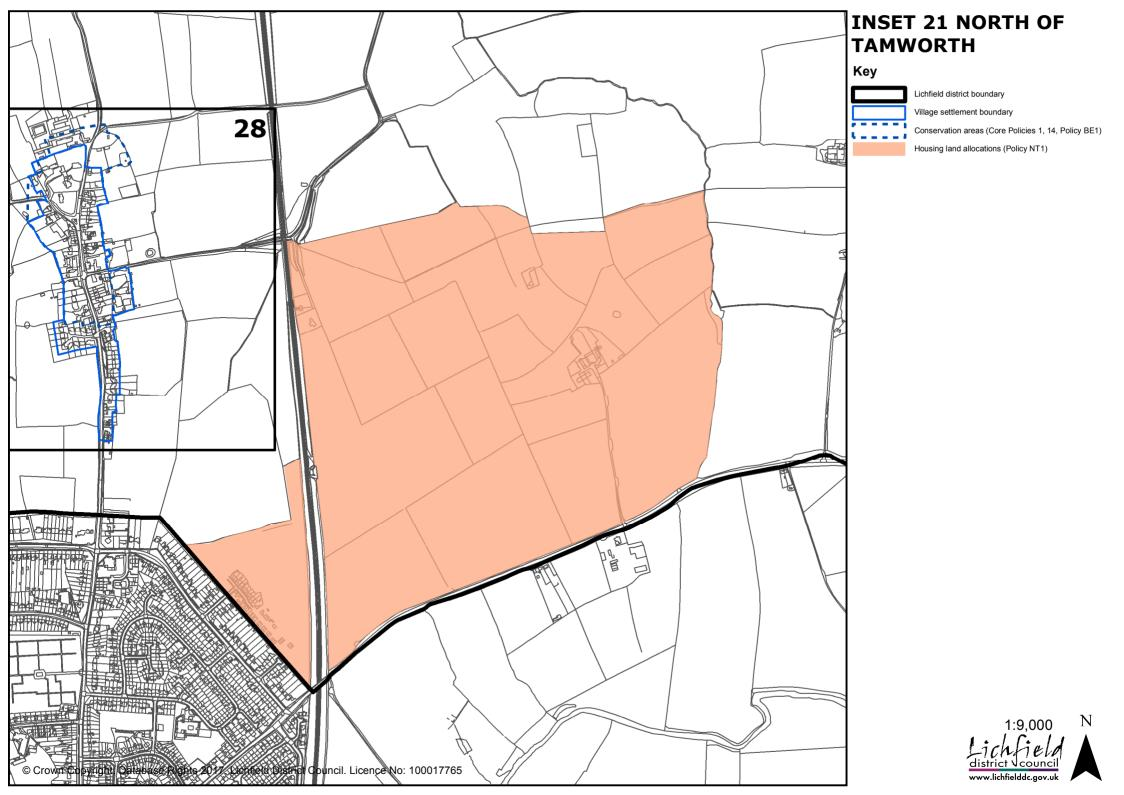


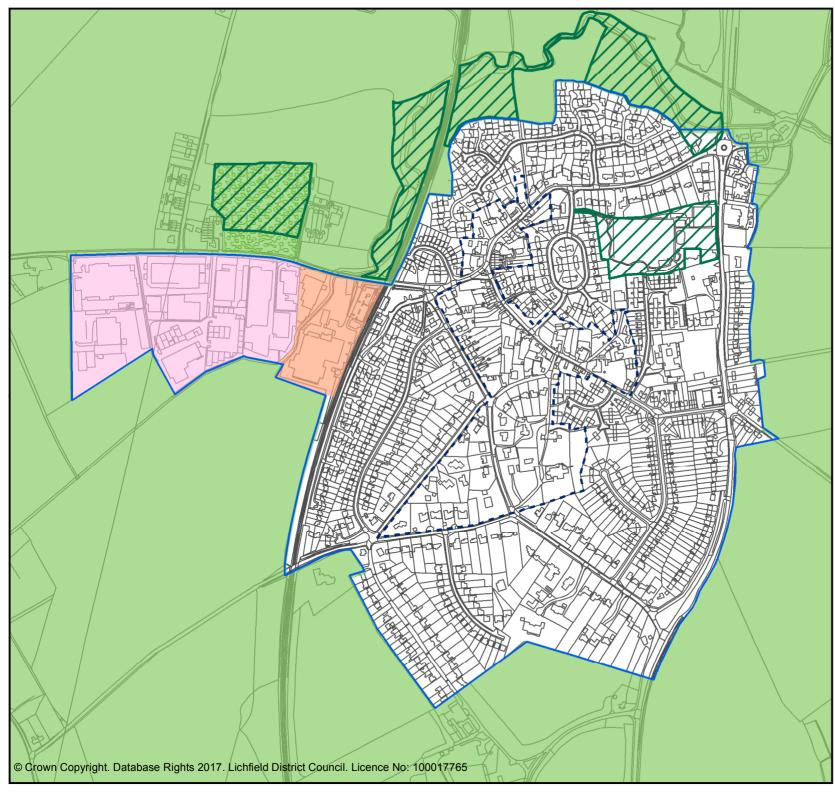




### **INSET 20 LONGDON**

All inset lies wthin the Cannock Chase SAC policy area (Policy NR7)





#### **INSET 22 SHENSTONE**

All inset lies within the Cannock Chase SAC policy area (Policy NR7)

#### Key

. . . .

Village settlement boundaries

Conservation areas (Core Policies 1, 14, Policy BE1)

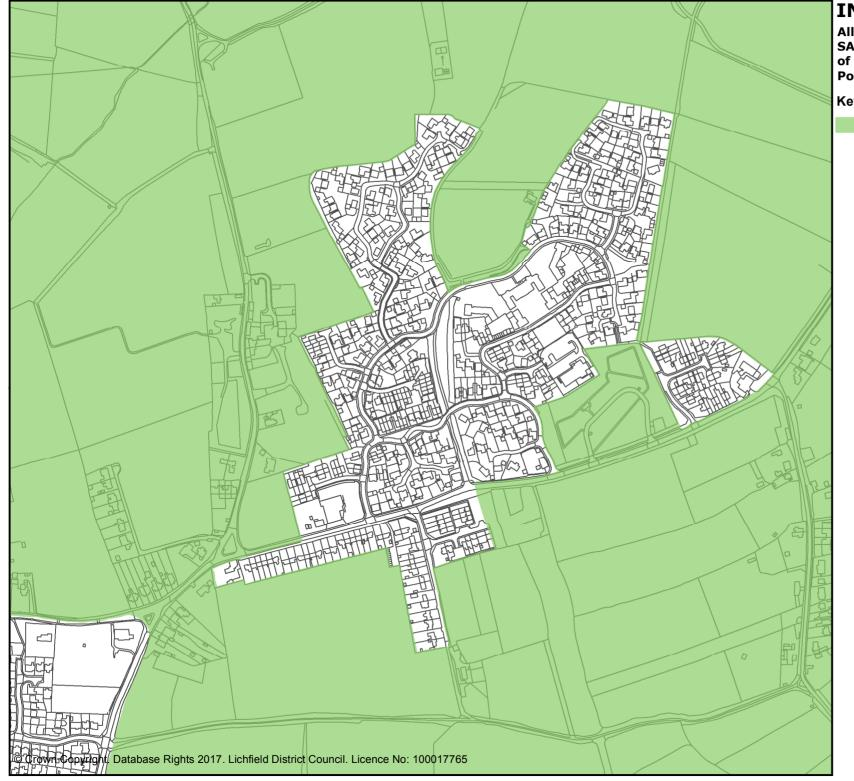
Housing land allocations (Policy S1) (see Shenstone Neighbourhood Plan Policy HA1)

Existing employment areas (Core Policies 1,7, EMP1)

77

Local green space (see Shenstone Neighbourhood Plan Policy GSC1) Trees & Woodlands (Ancient Woodland) (Core policy 13, Policies SC2,HSC1,NR4) 22 <del>2</del> 2 2 2 2



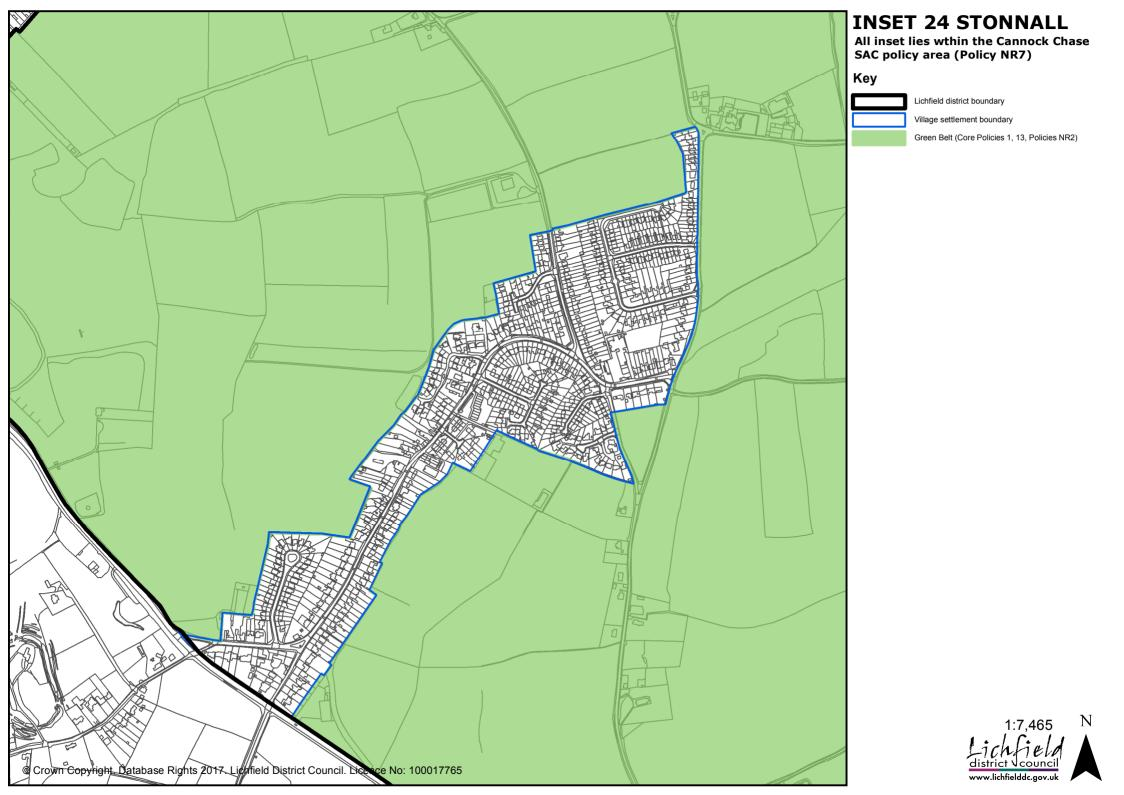


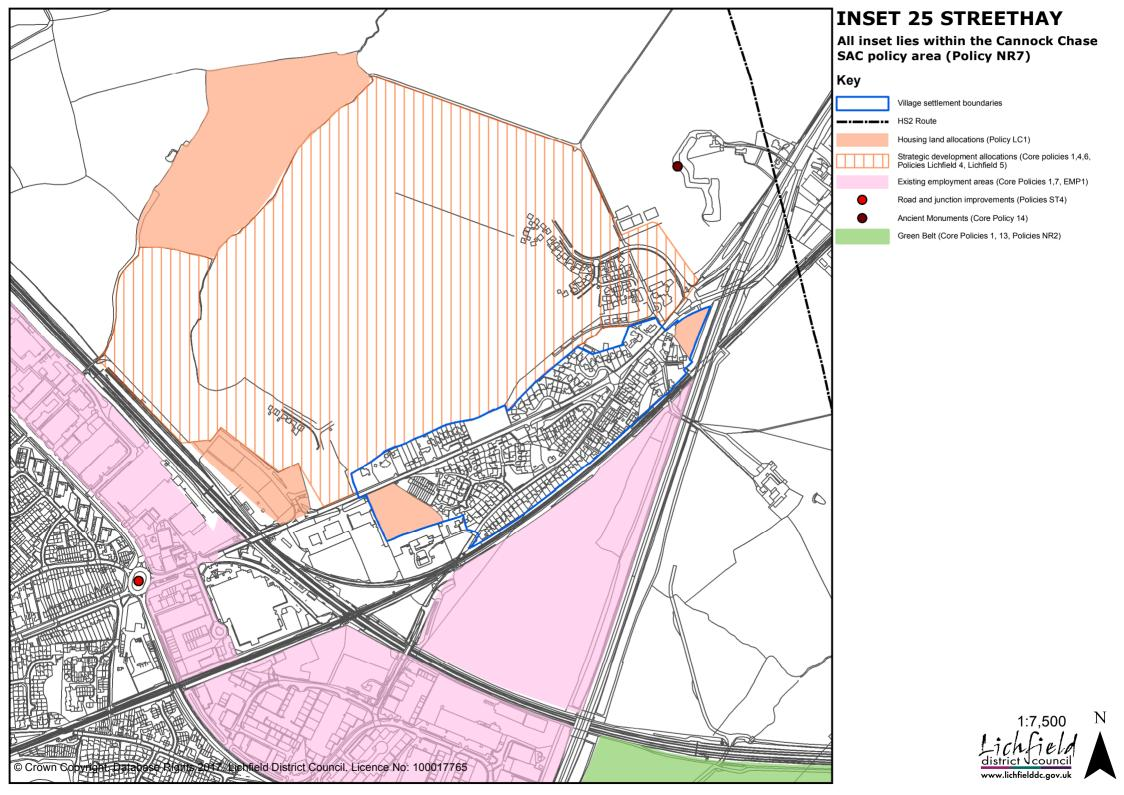
#### **INSET 23 ST MATTHEWS**

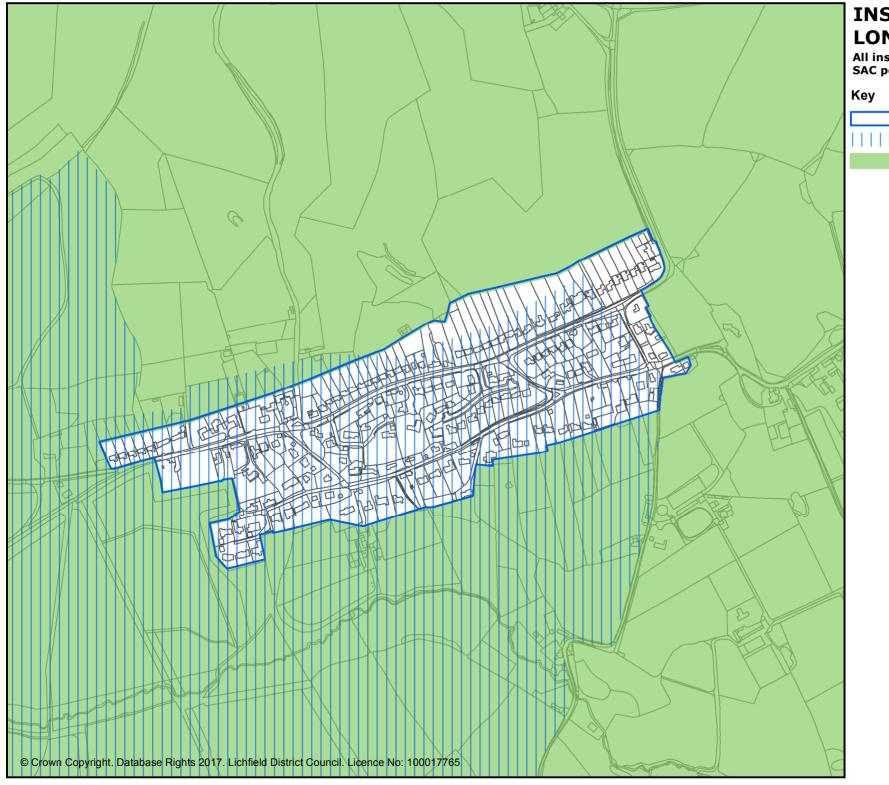
All inset lies within the Cannock Chase SAC policy area (Policy NR7) & Forest of Mercia (Core Policies 1, 13, 14, Policy SC2)

Key









#### INSET 26 UPPER LONGDON

All inset lies wthin the Cannock Chase SAC policy area (Policy NR7)

Village settlement boundary

Area of Outstanding Natural Beauty (Core Policies 1, 9, Policy NR10)



