LICHFIELD DISTRICT



LOCAL PLAN 2008-2029 **POLICIES MAPS**

Lichfield district Scouncil www.lichfielddc.gov.uk

LICHFIELD DISTRICT LOCAL PLAN POLICIES MAPS

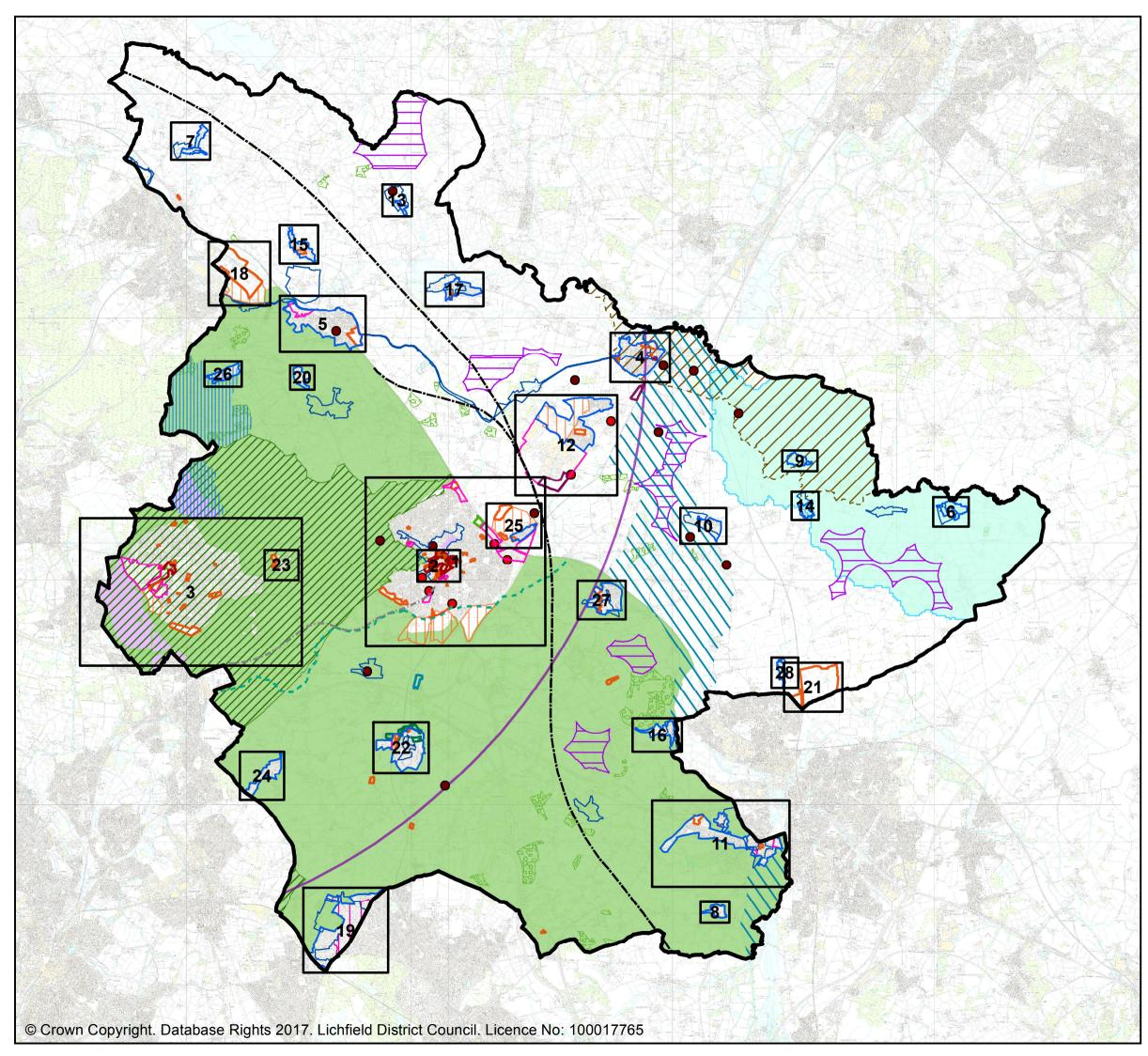
- Lichfield District Local Plan Policies Map
- Inset 1 Lichfield
- Inset 2 Lichfield City Centre
- Inset 3 Burntwood
- Inset 4 Alrewas
- **Inset 5** Armitage with Handsacre
- **Inset 6** Clifton Campville
- Inset 7 Colton
- Inset 8 Drayton Bassett
- **Inset 9** Edingale

Inset 10 Elford

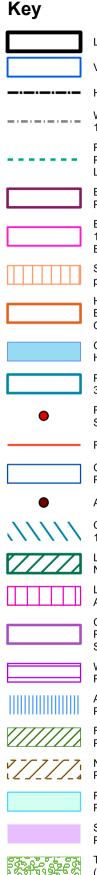
- **Inset 11** Fazeley, Mile Oak & Bonehill
- **Inset 12** Fradley
- Inset 13 Hamstall Ridware
- Inset 14 Harlaston
- **Inset 15** Hill Ridware
- Inset 16 Hopwas
- **Inset 17** Kings Bromley
- **Inset 18** East of Rugeley
- **Inset 19** Little Aston
- Inset 20 Longdon
- Inset 21 North of Tamworth
- **Inset 22** Shenstone
- Inset 23 St Matthews
- Inset 24 Stonnall
- **Inset 25** Streethay
- **Inset 26** Upper Longdon
- **Inset 27** Whittington
- Inset 28 Wigginton

district Vcounci

www.lichfielddc.gov.uk



LICHFIELD DISTRICT LOCAL PLAN POLICIES MAP



Lichfield district boundary

Village settlement boundaries

HS2 Route

Walsall - Lichfield Rail Line (Core Policies 1, 5)

Route for a restored Lichfield Canal (Core Policies 1,9,13, Policies HSC1, Lichfield 1, Lichfield 2, IP2)

Employment land allocations (Core Policies 1,7, Policy EMP1)

Existing employment areas (Core Policies 1,7, Policies Lichfield 3, Burntwood 3, EMP1)

Strategic development allocations (Core policies 1,4,6)

Housing land allocations (Policies LC1, B1, NT1, R1, F1, A1, AH1, FZ1, S1, W1, OR1)

Gypsy & traveller site allocation (Policies H3, GT1)

Proposed office allocation (Policy Lichfield 3)

Road and junction improvements (Policies ST4, ST5)

Road line safeguarding (Policy ST3)

Conservation areas (Core Policies 1, 14, Policy BE1)

Ancient Monuments (Core Policy 14)

Central Rivers Initiative (Core Policies 1,9,13, Policies NR5,NR6,Alr1,Alr3)

Local green space (see Shenstone Neighbourhood Plan)

Little Aston Park Density Policy (see Little Aston Neighbourhood Plan)

Cannock Chase SAC policy area (Core Policies 1,9,13, Policies SC2,NR3,NR5,NR7, Burntwood 1)

Wind energy areas of opportunity (Core Policy 3, Policy SC2)

Area of Outstanding Natural Beauty (Core Policies 1, 9, Policy NR10)

Forest of Mercia (Core Policies 1, 13, 14, Policy SC2)

National Forest (Core Policies 1, 13, 14, Policies SC2, NR3, Alr1, NR11)

River Mease SAC water catchment (Core Policy 13, Policies NR8, NR9)

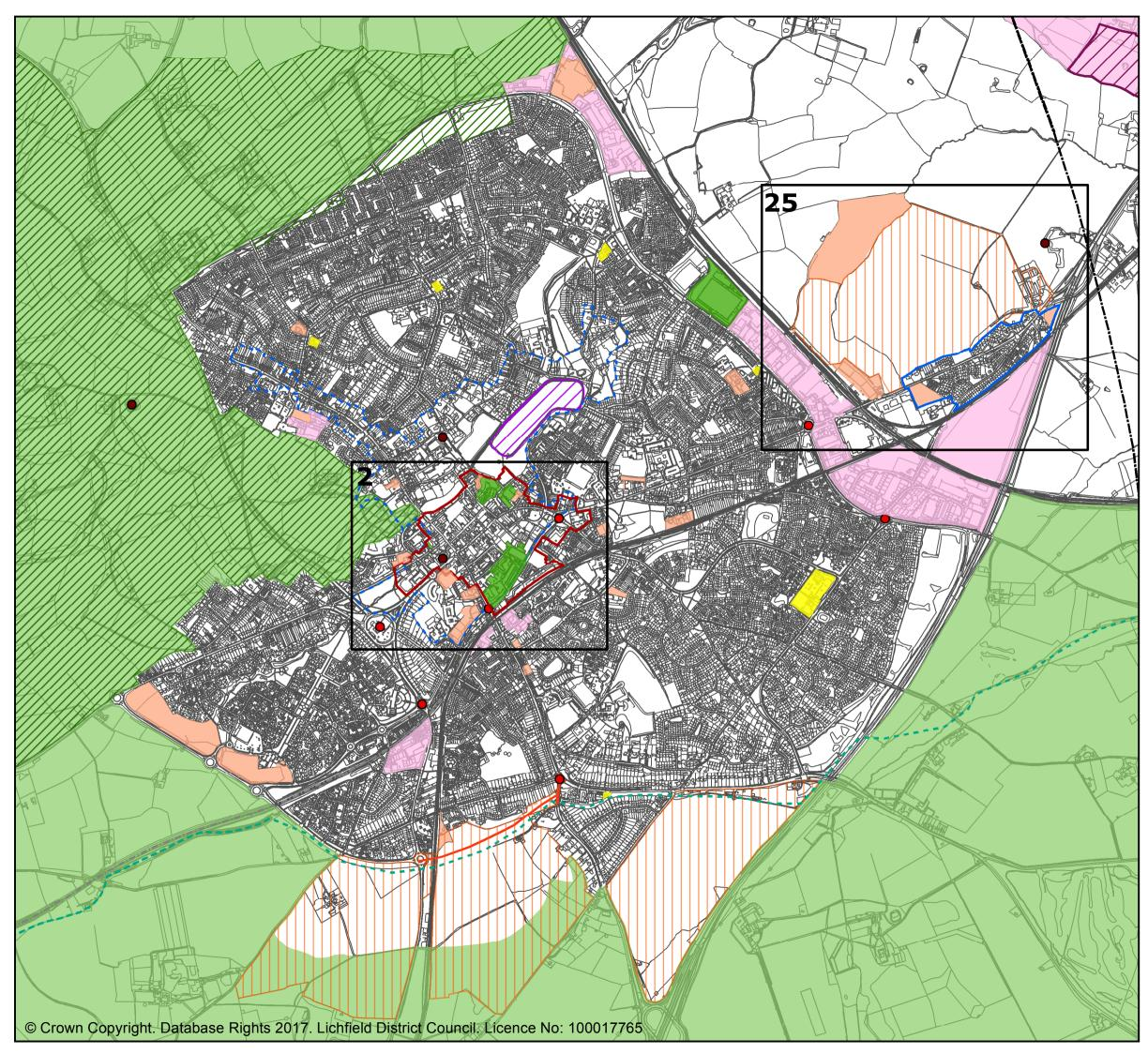
Site of Special Scientific Interest (Core Policy 13, Policy NR9)

Trees & Woodlands (Ancient Woodland) (Core policy 13, Policies SC2,HSC1,NR4)

Green Belt (Core Policies 1, 13, Policies NR2, Lichfield 1, B1, FZ1, S1, W1)



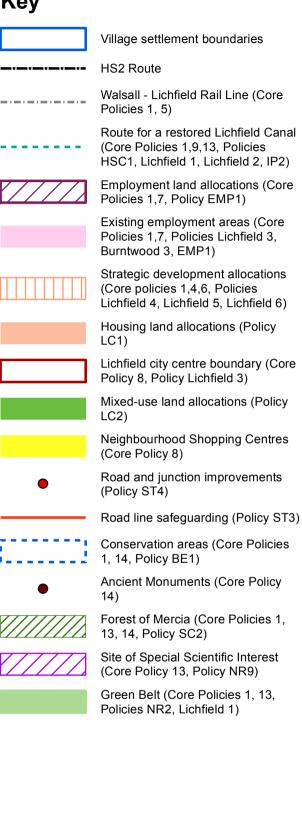




INSET 1 LICHFIELD

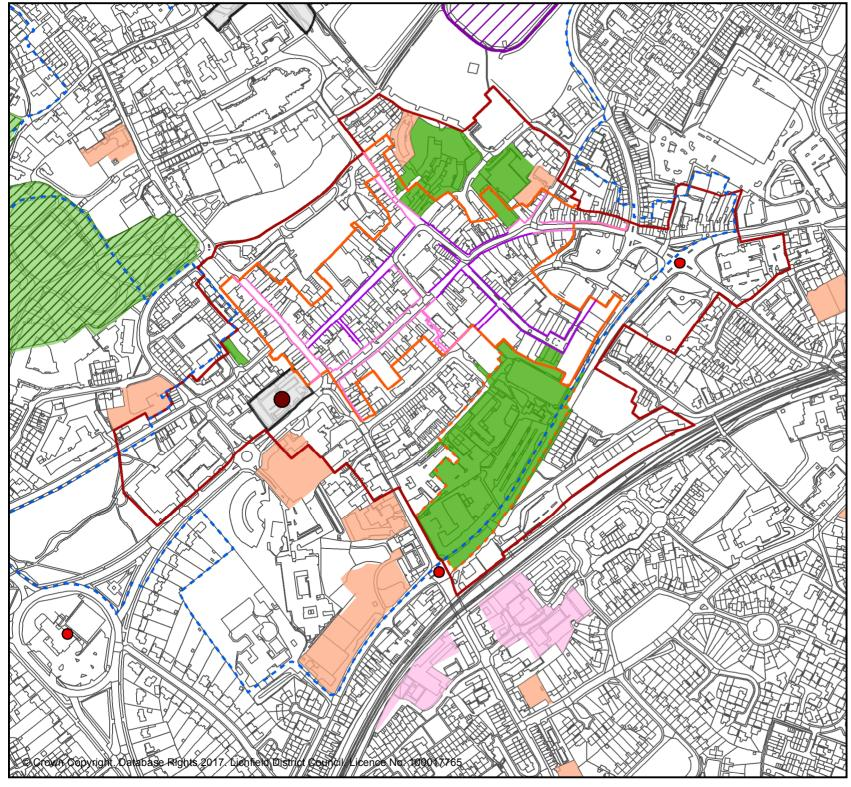
All inset lies wthin the Cannock Chase SAC policy area (Policy NR7)







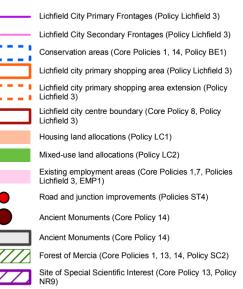




INSET 2 LICHFIELD CITY CENTRE

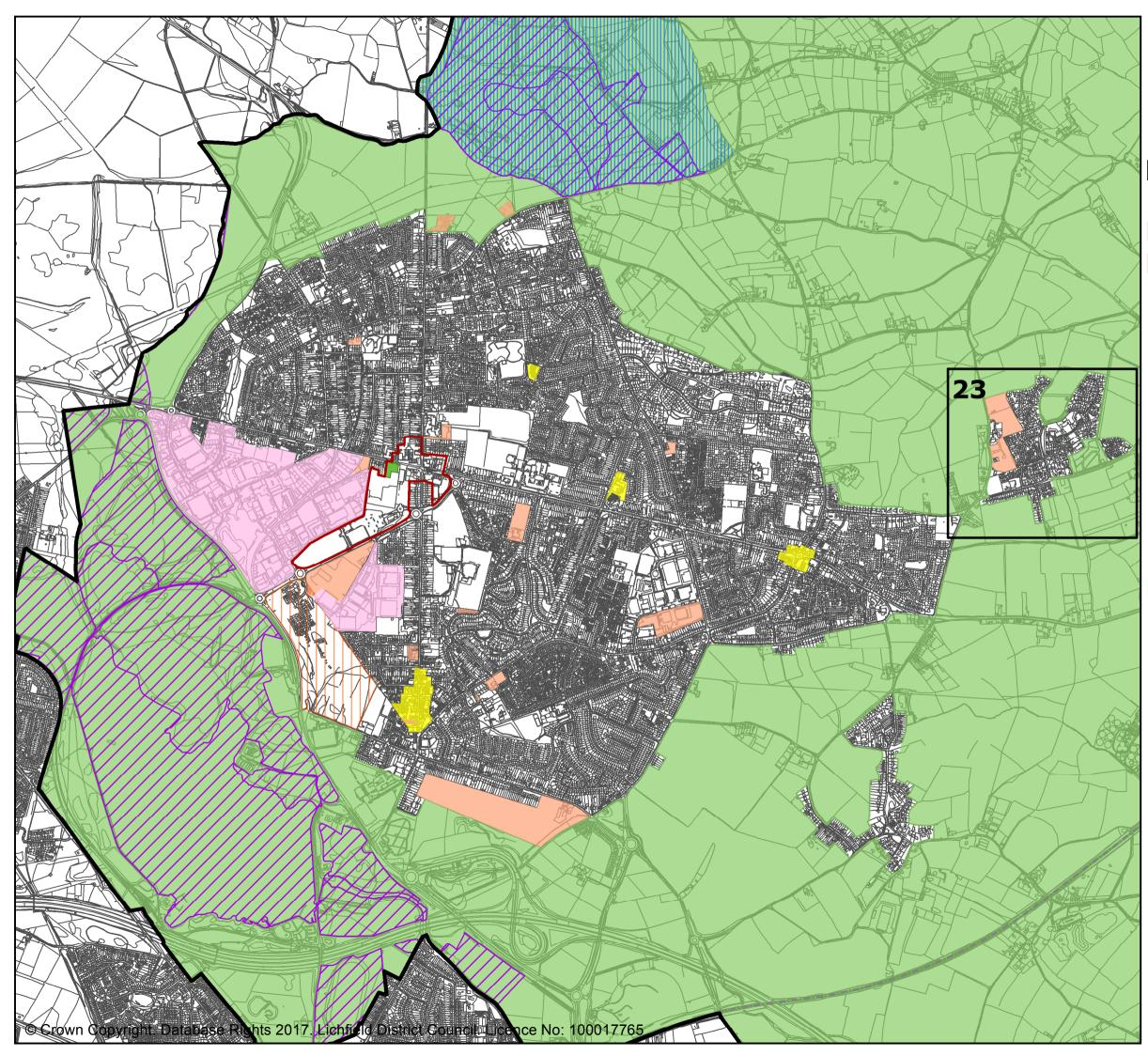
All inset lies wthin the Cannock Chase SAC policy area (Policy NR7)

Key



Green Belt (Core Policies 1, 13, Policies NR2, Lichfield





INSET 3 BURNTWOOD

All inset lies wthin the Cannock Chase SAC policy area (Policy NR7) & Forest of Mercia (Core Policies 1, 13, 14, Policy SC2)

Key

Lichfield district boundary

Walsall - Lichfield Rail Line (Core Policies 1. 5)

Employment land allocations (Core Policies 1,7, Policy EMP1)

Town centre boundary (Core Policy 8, Policy Burntwood 3)

Existing employment areas (Core Policies 1,7, Policies Lichfield 3, Burntwood 3, EMP1)

Strategic development allocations (Core policies 1,4,6, Policies Burntwood 4, Burntwood 5)

Housing land allocations (Policy B1)

Mixed-use land allocations (Policy B2)

Neighbourhood Shopping Centres (Core Policy 8)

Ancient Monuments (Core Policy 14)

Central Rivers Initiative (Core Policies 1,9,13, Policies NR5,NR6,Alr1,Alr3)


Area of Outstanding Natural Beauty (Core Policies 1, 9, Policy NR10)

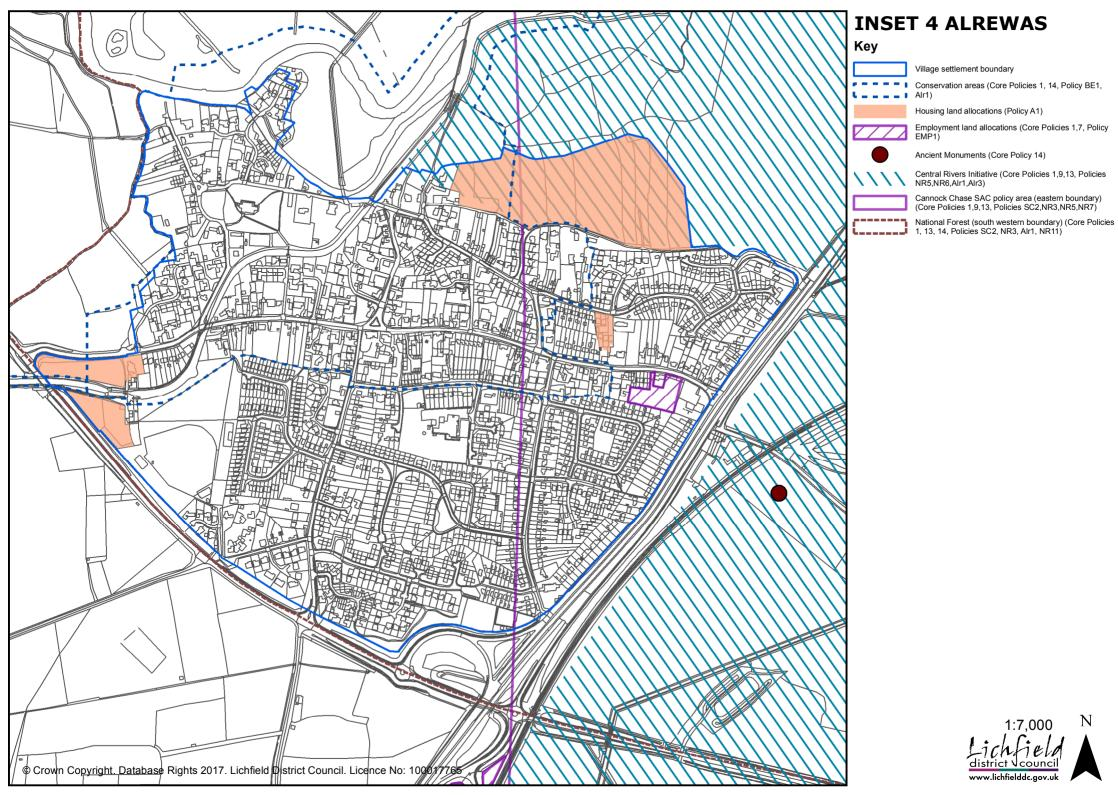
Site of Special Scientific Interest (Core Policy 13, Policy NR9)

Green Belt (Core Policies 1, 13, Policies NR2, B1)

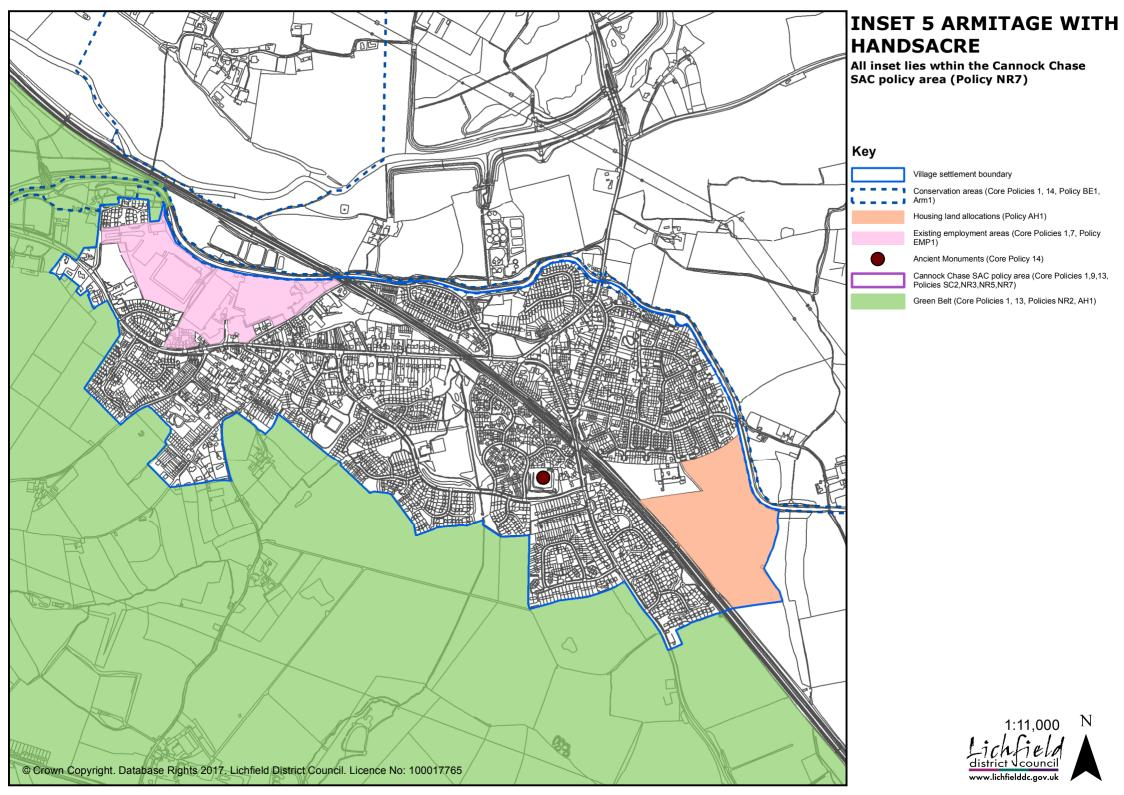


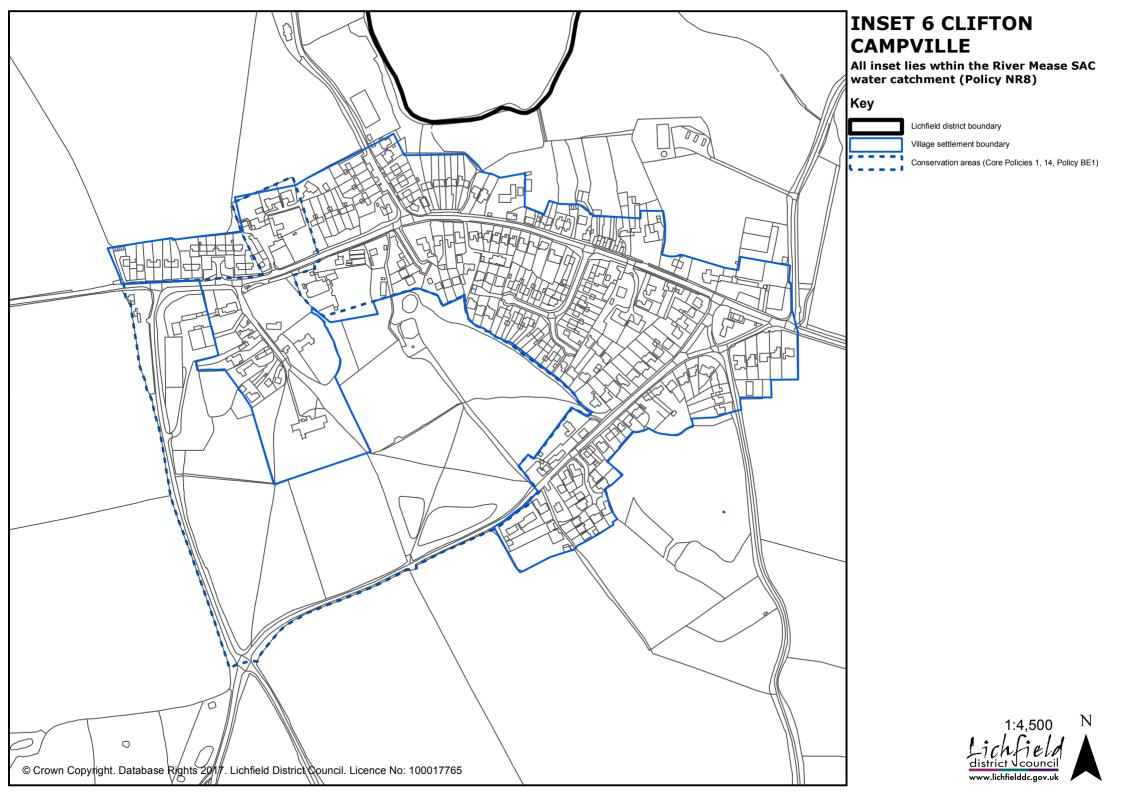


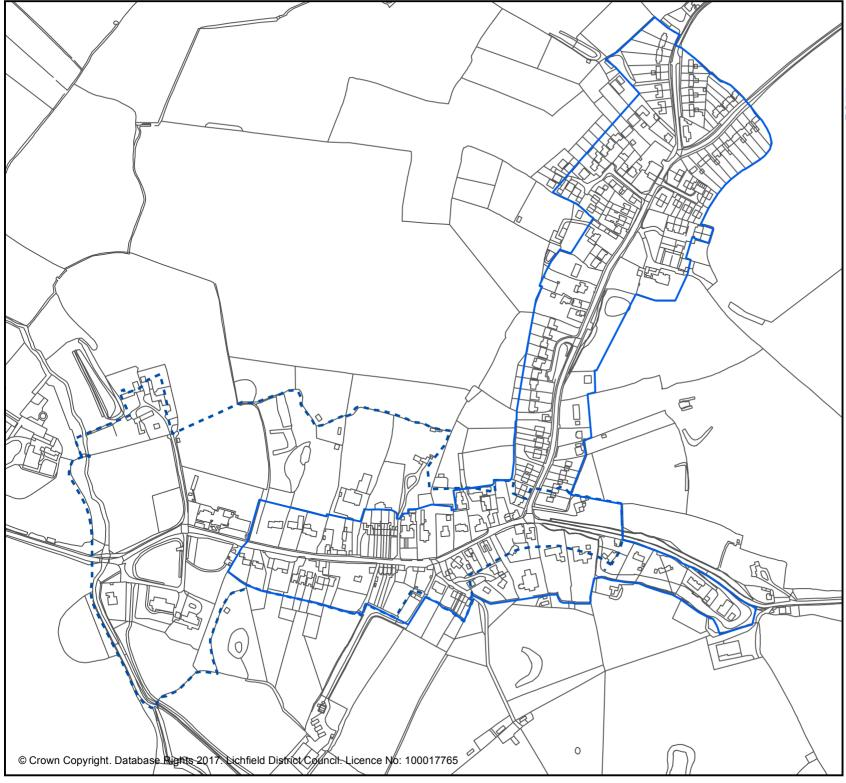




Ν







INSET 7 COLTON

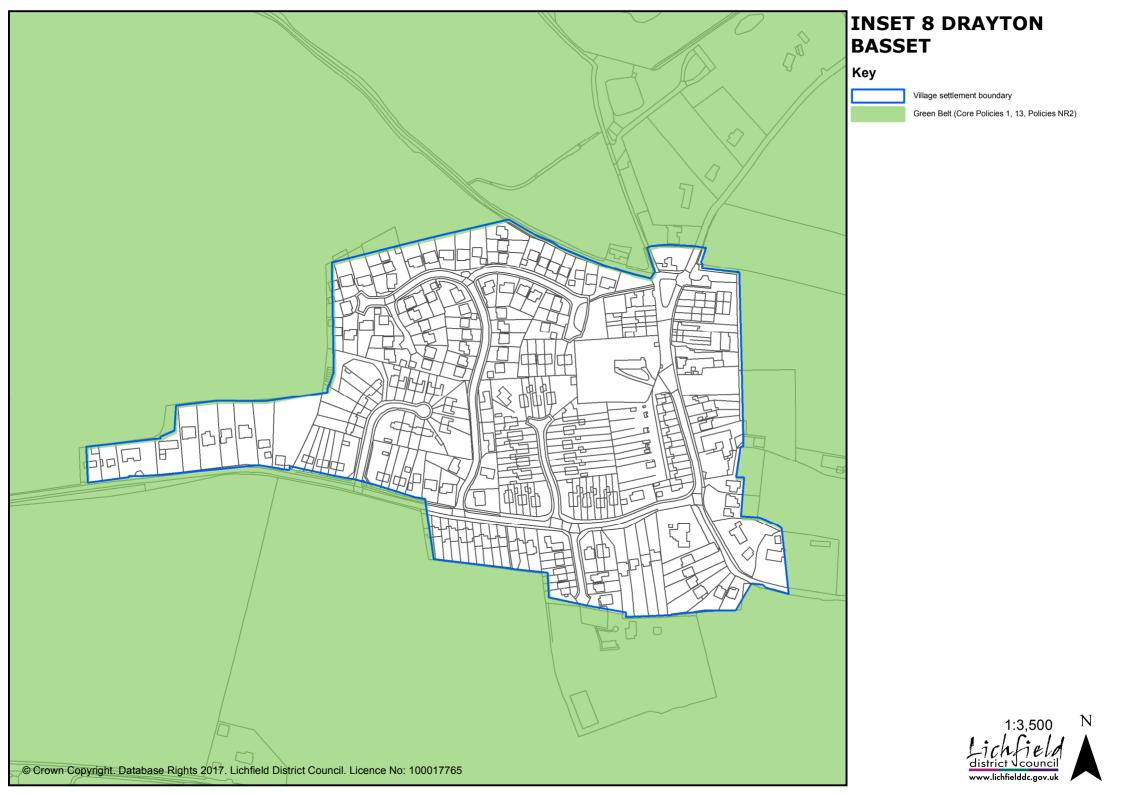
All inset lies wthin the Cannock Chase SAC policy area (Policy NR7)

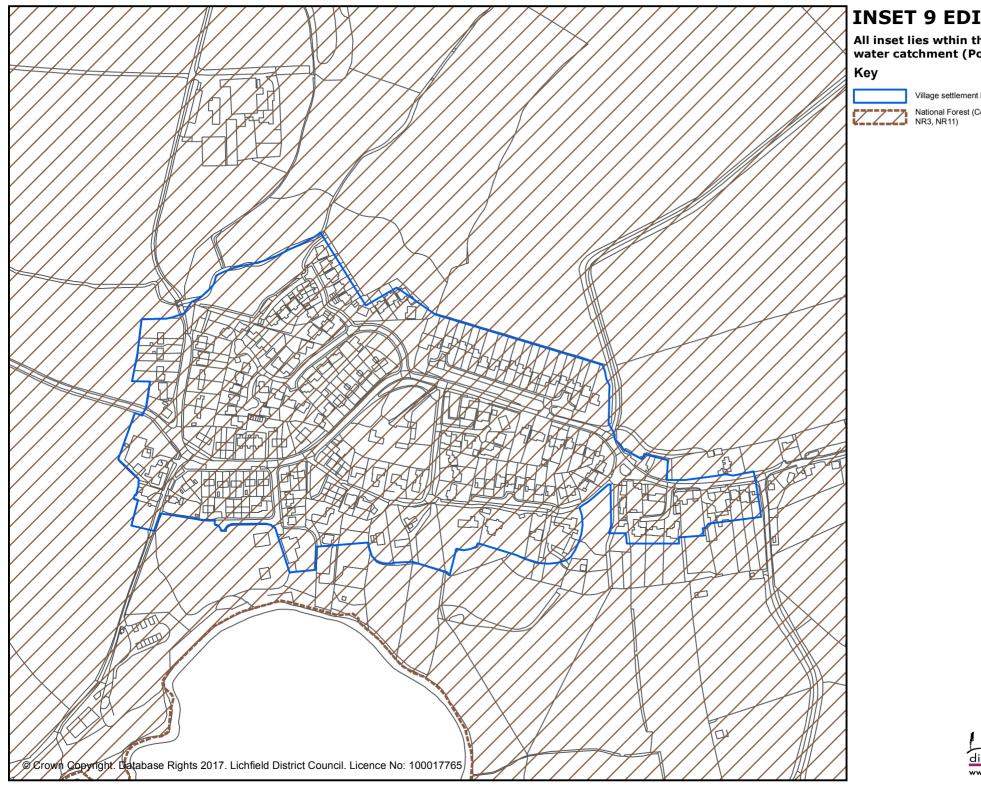
Key

Village settlement boundary

Conservation areas (Core Policies 1, 14, Policy BE1)







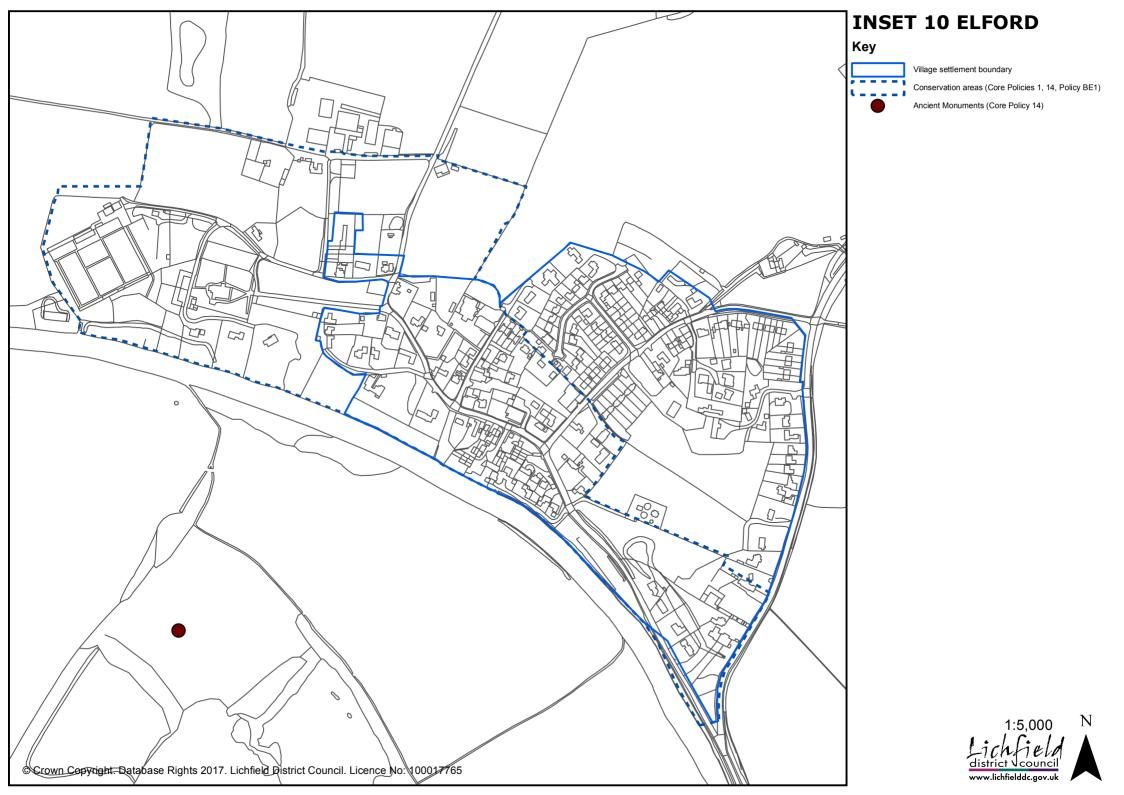
INSET 9 EDINGALE

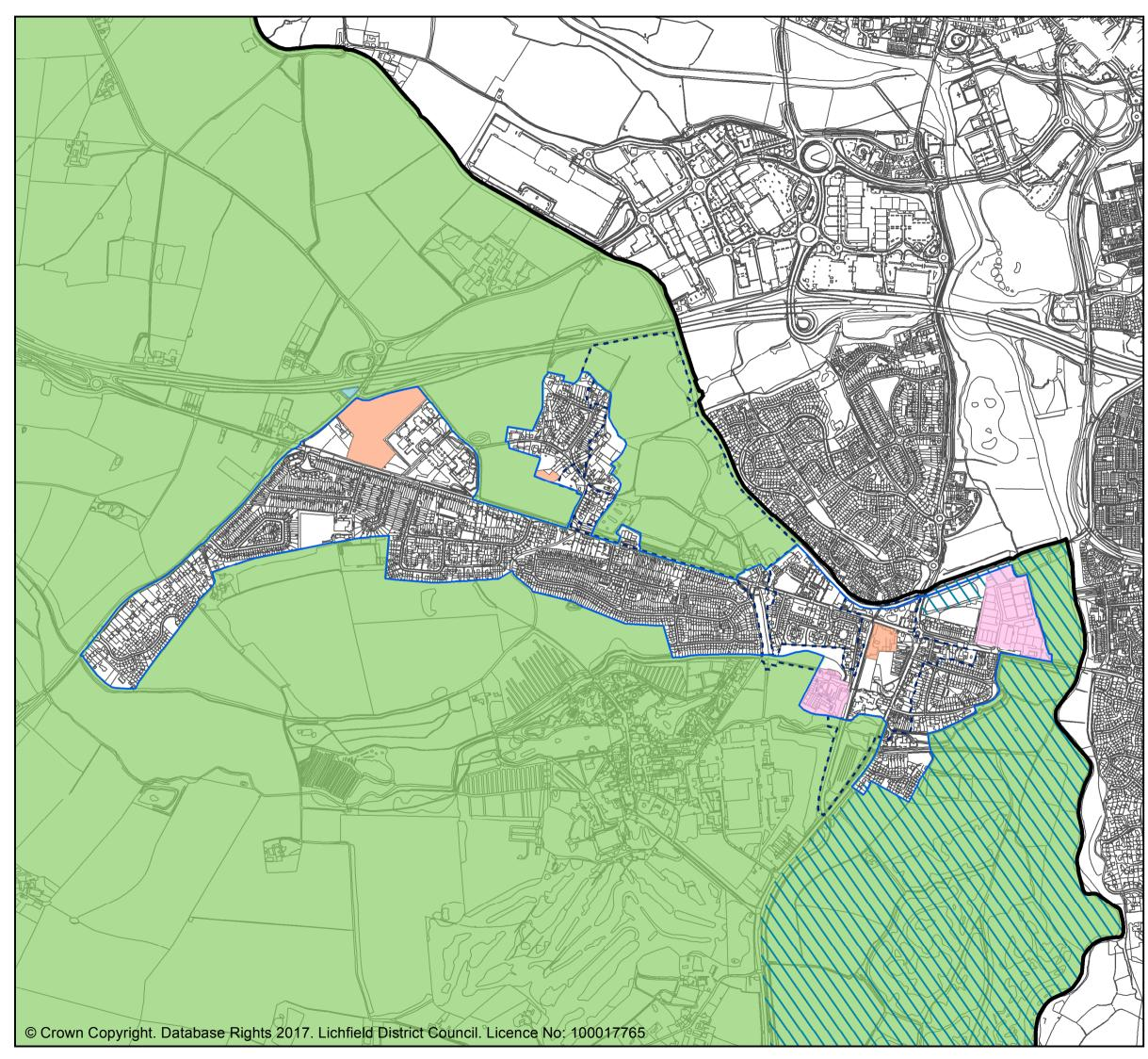
All inset lies wthin the River Mease SAC water catchment (Policy NR8)

Village settlement boundary

National Forest (Core Policies 1, 13, 14, Policies SC2, NR3, NR11)







INSET 11 FAZELEY, MILE OAK & BONEHILL









Lichfield district boundary

Village settlement boundaries

Conservation areas (Core Policies 1, 14, Policy BE1)

Housing land allocations (Policy FZ2)

Existing employment areas (Core Policies 1,7, Policies Lichfield 3, Burntwood 3, EMP1)

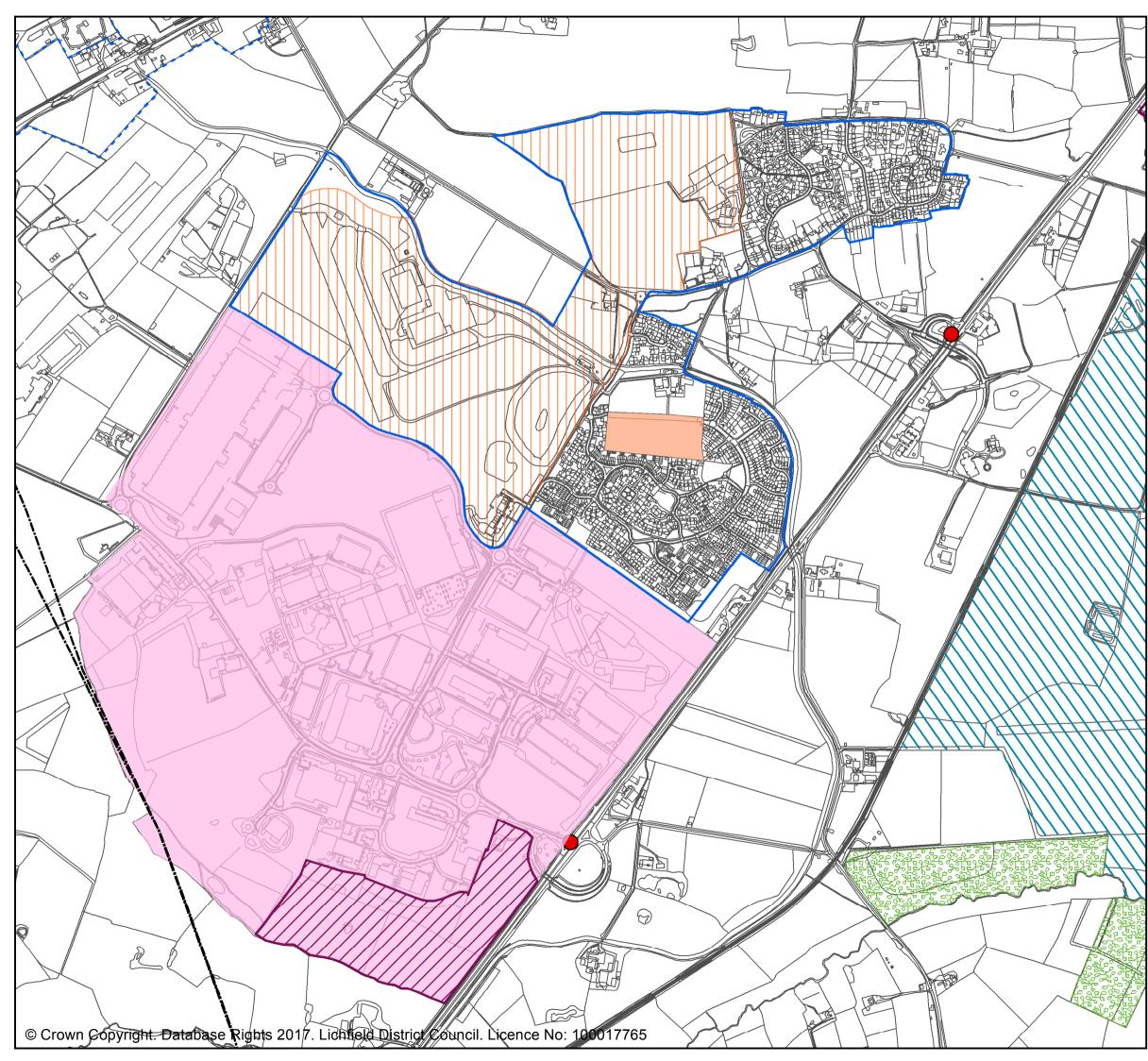
Gypsy & traveller site allocation (Policies H3, GT1)

Central Rivers Initiative (Core Policies 1,9,13, Policies NR5,NR6)

Green Belt (Core Policies 1, 13, Policies NR2, FZ1)







INSET 12 FRADLEY All inset lies wthin the Cannock Chase SAC policy area (Policy NR7)



















Village settlement boundaries

HS2 Route

Employment land allocations (Core Policies 1,7, Policy EMP1)

Existing employment areas (Core Policies 1,7, Policies Lichfield 3, Burntwood 3, EMP1)

Strategic development allocations (Core policies 1,4,6)

Housing land allocations (Policy F1)

Road and junction improvements (Policies ST5)

Conservation areas (Core Policies 1, 14, Policy BE1)

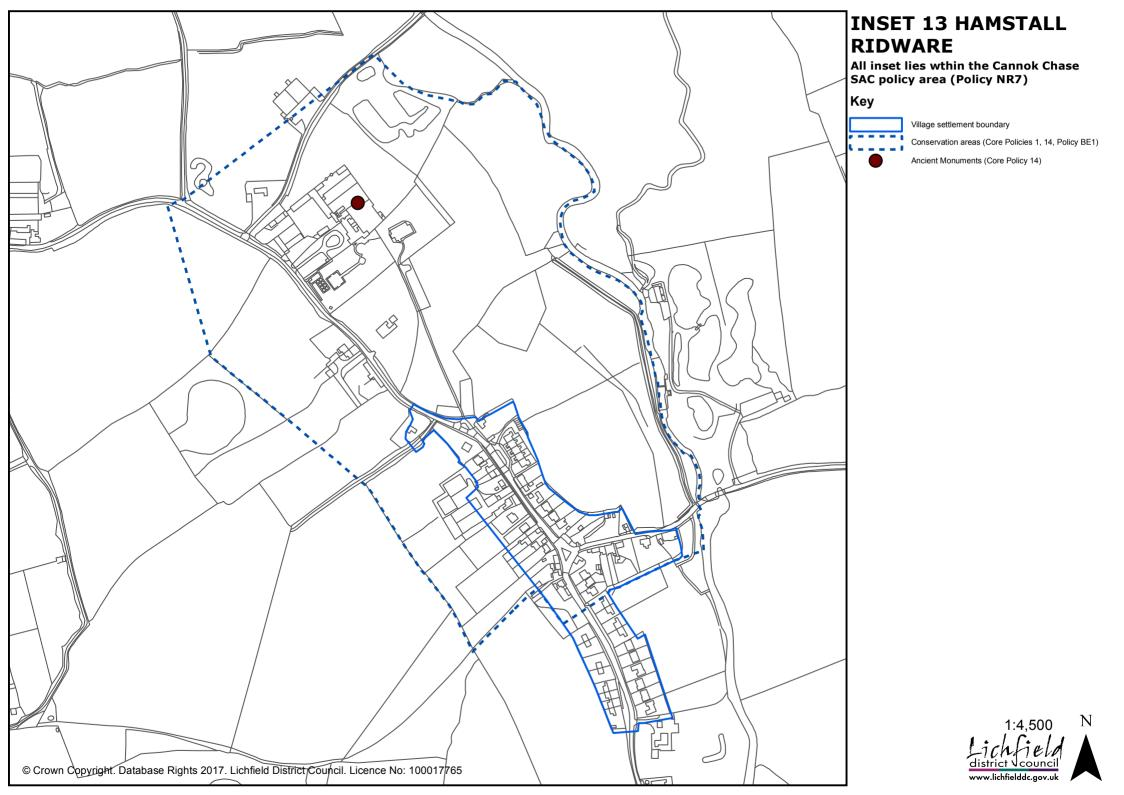
Central Rivers Initiative (Core Policies 1,9,13, Policies NR5,NR6,Alr1,Alr3)

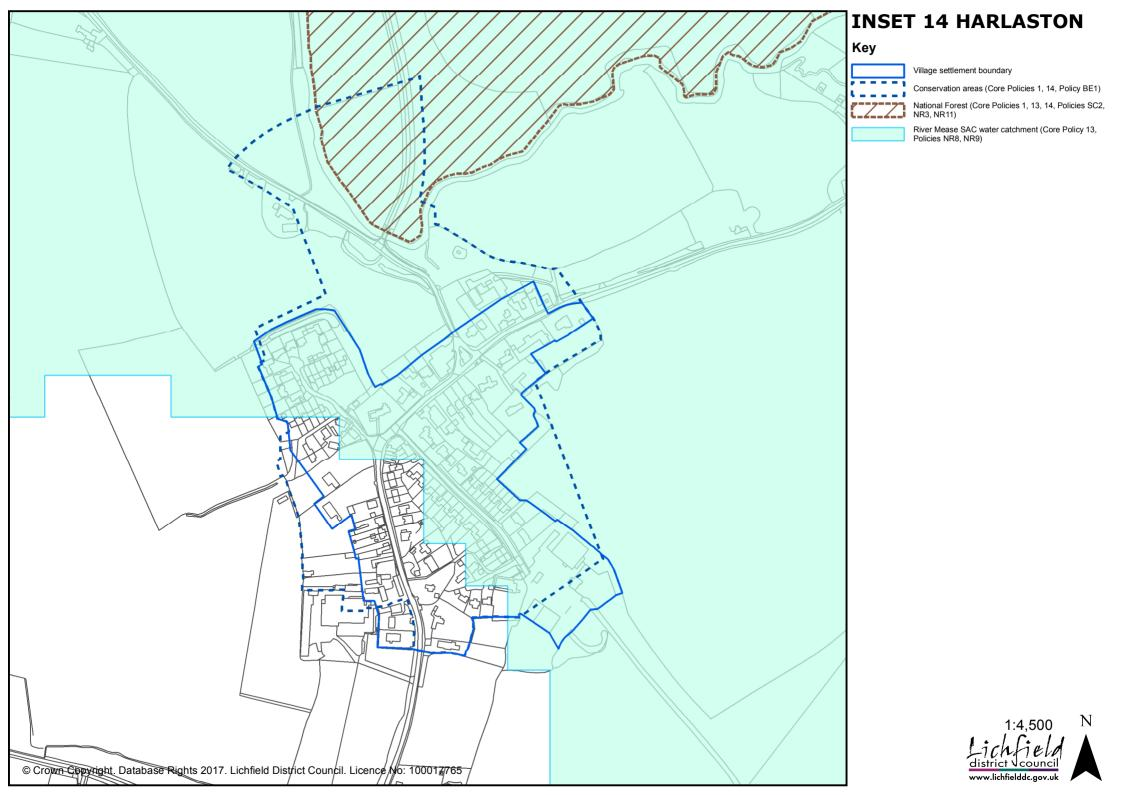
Local green space (see Shenstone Neighbourhood Plan)

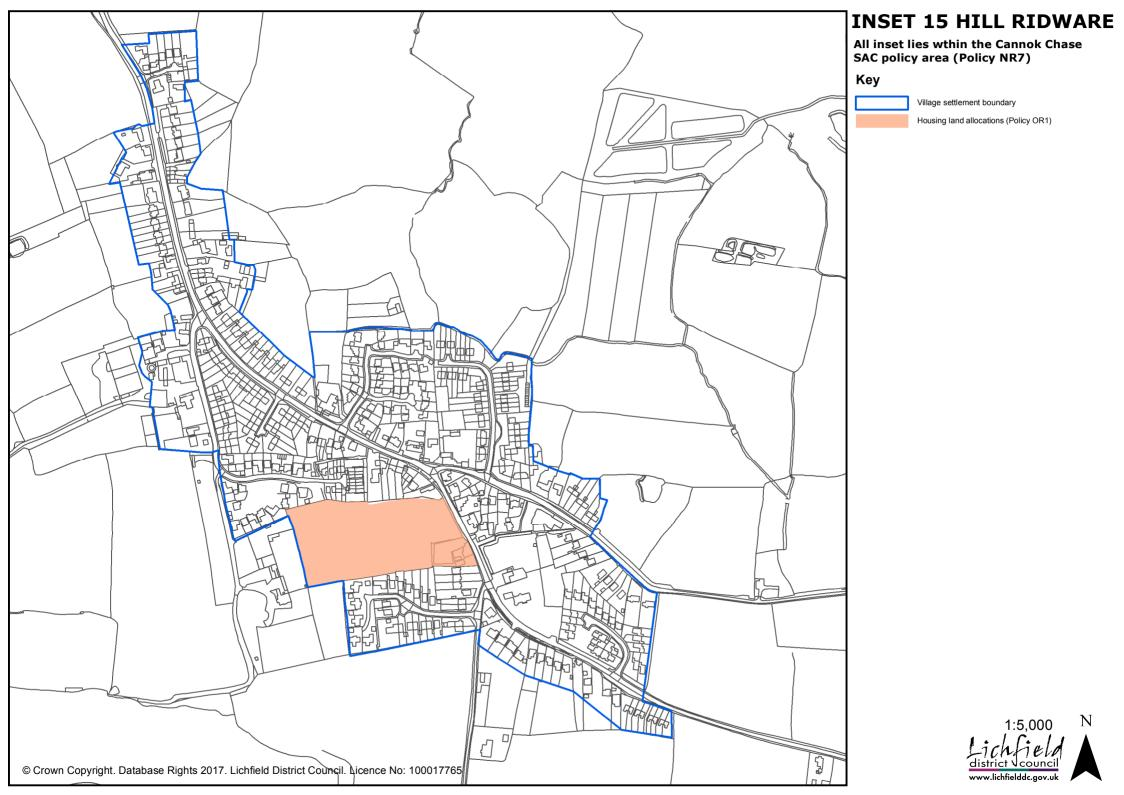
Trees & Woodlands (Ancient Woodland) (Core policy 13, Policies SC2,HSC1,NR4)

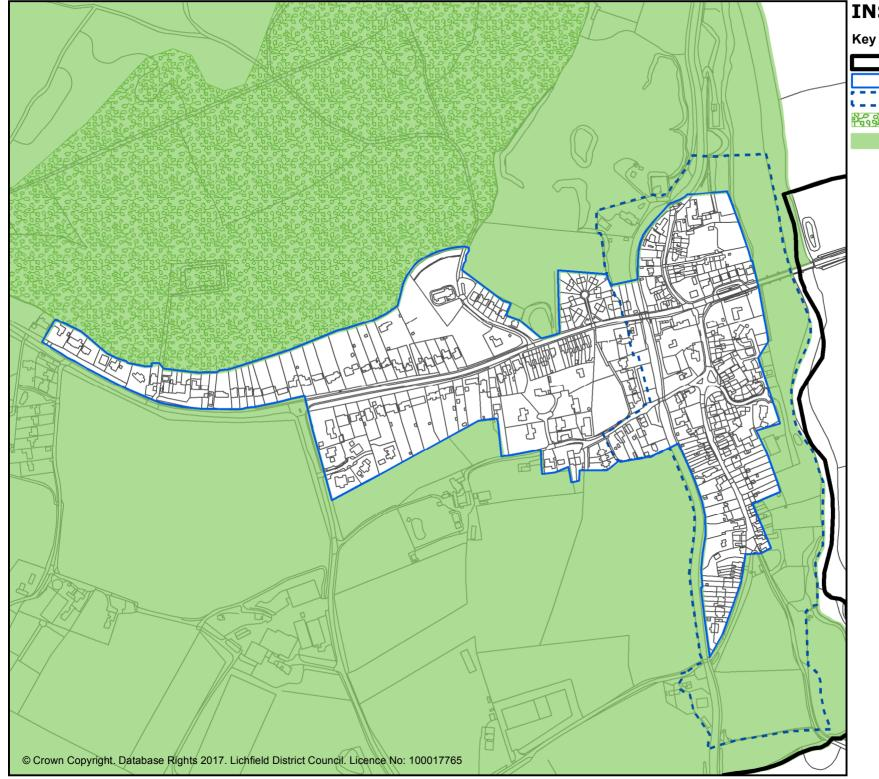




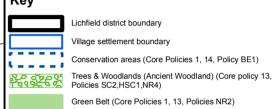




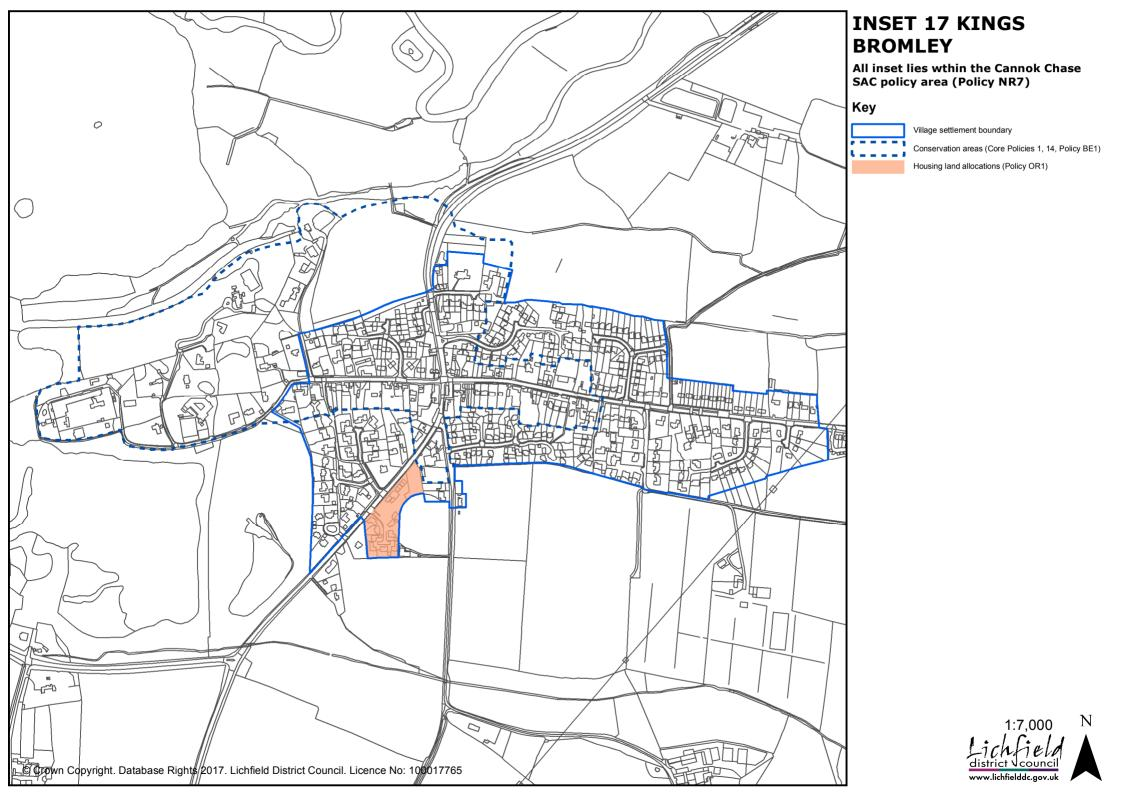


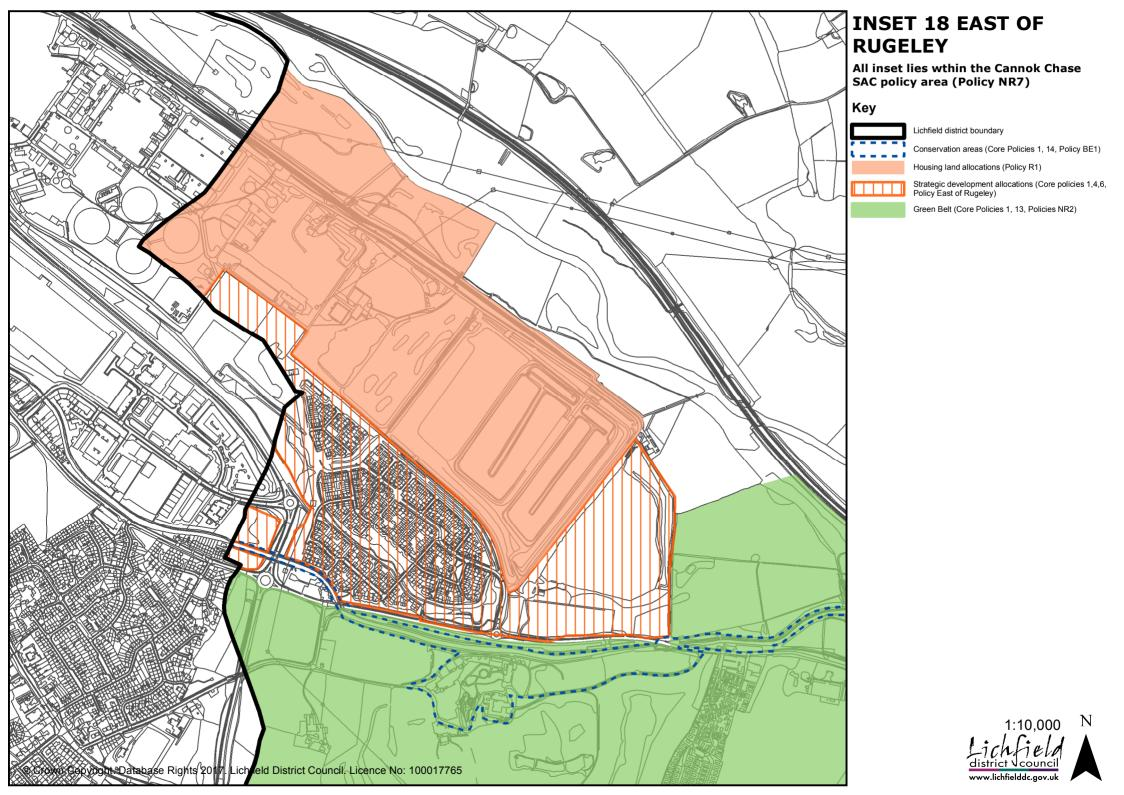


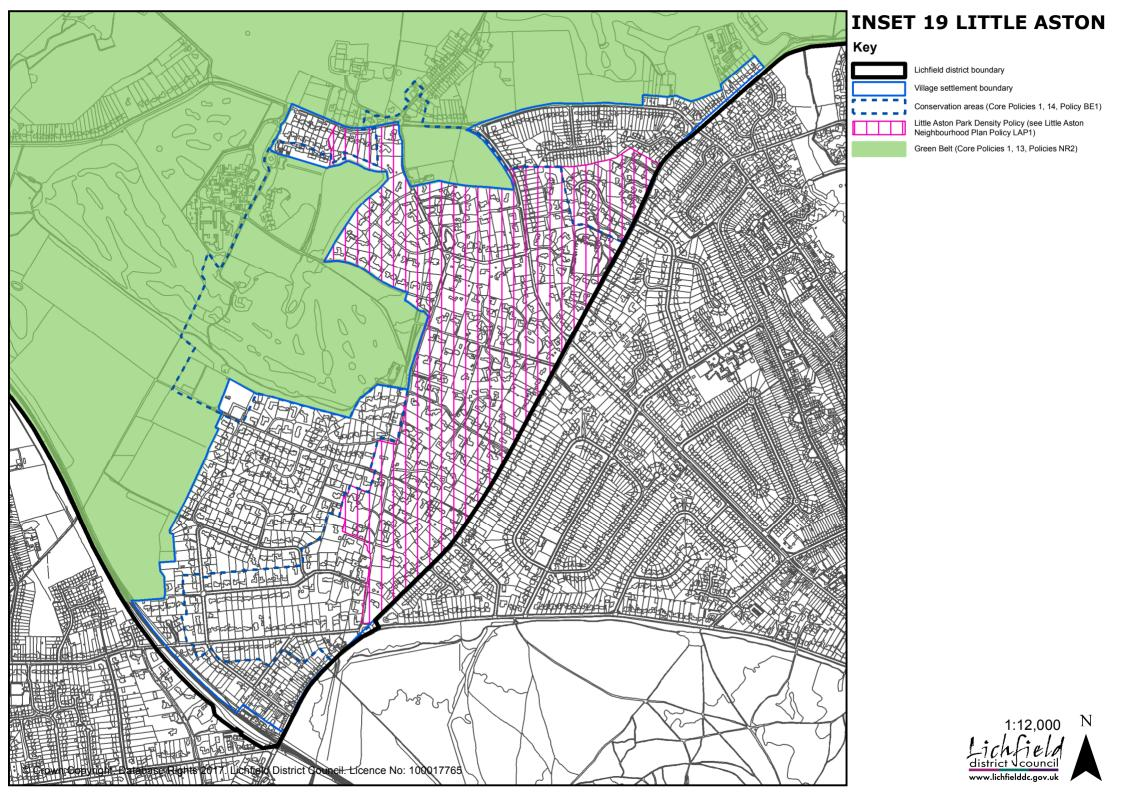
INSET 16 HOPWAS

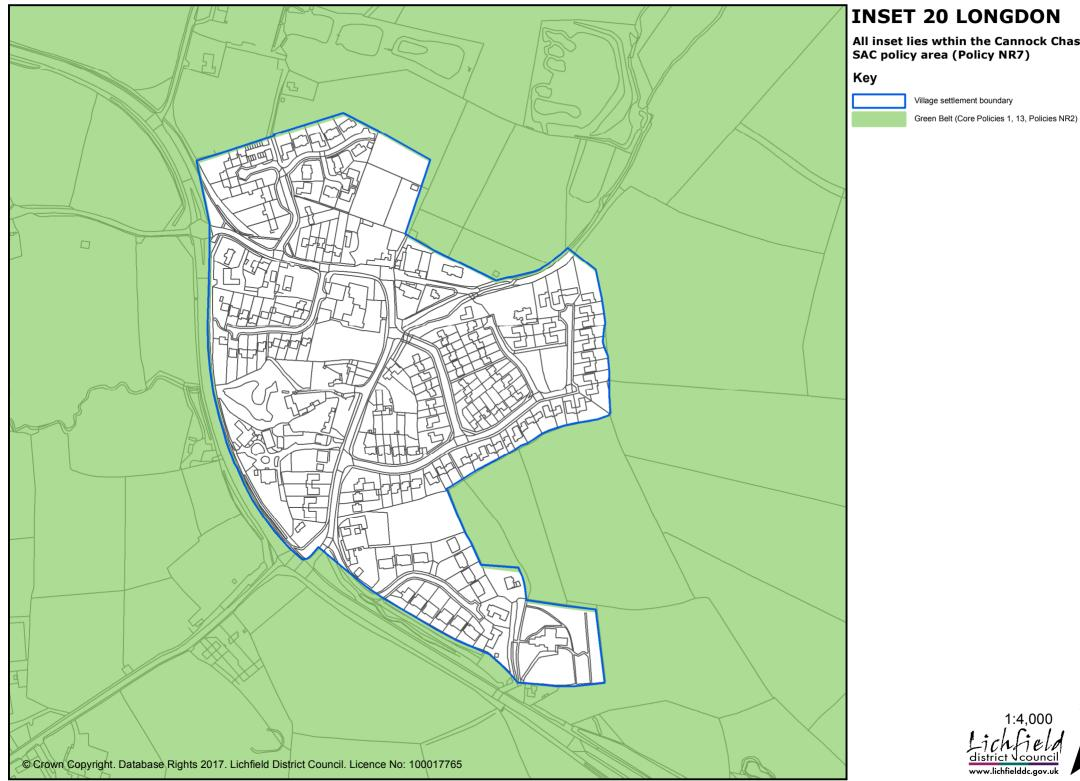








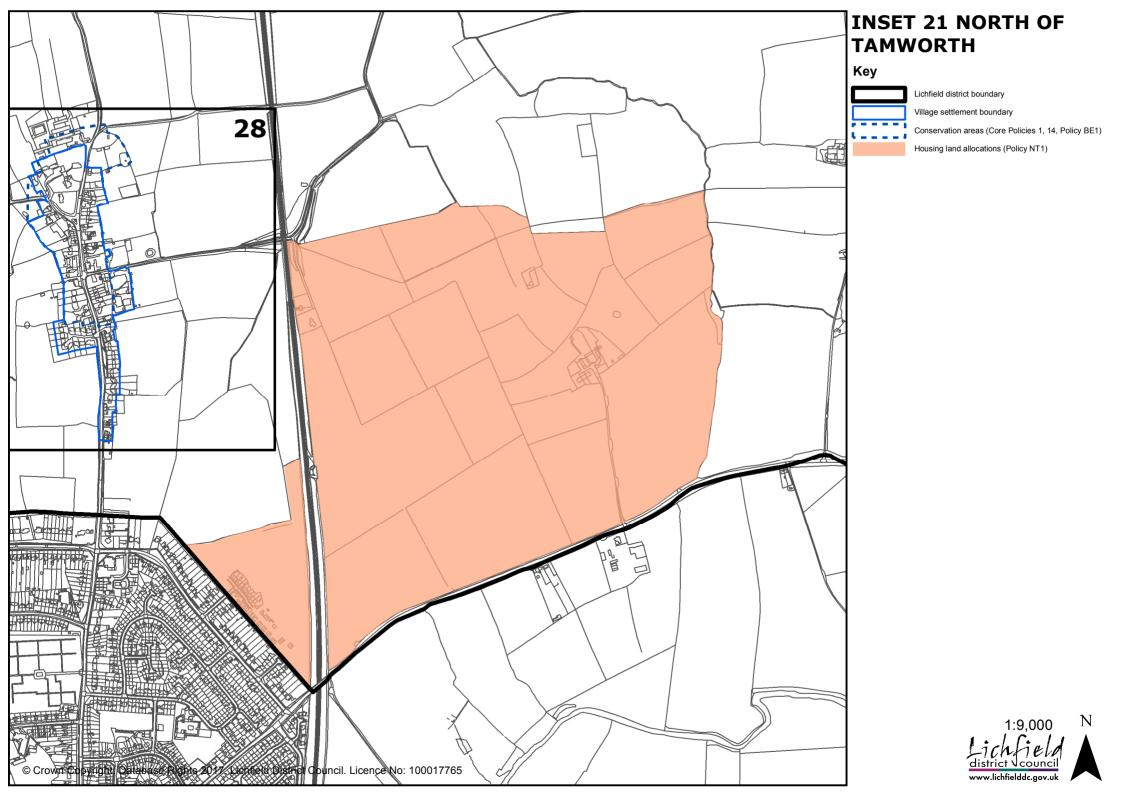


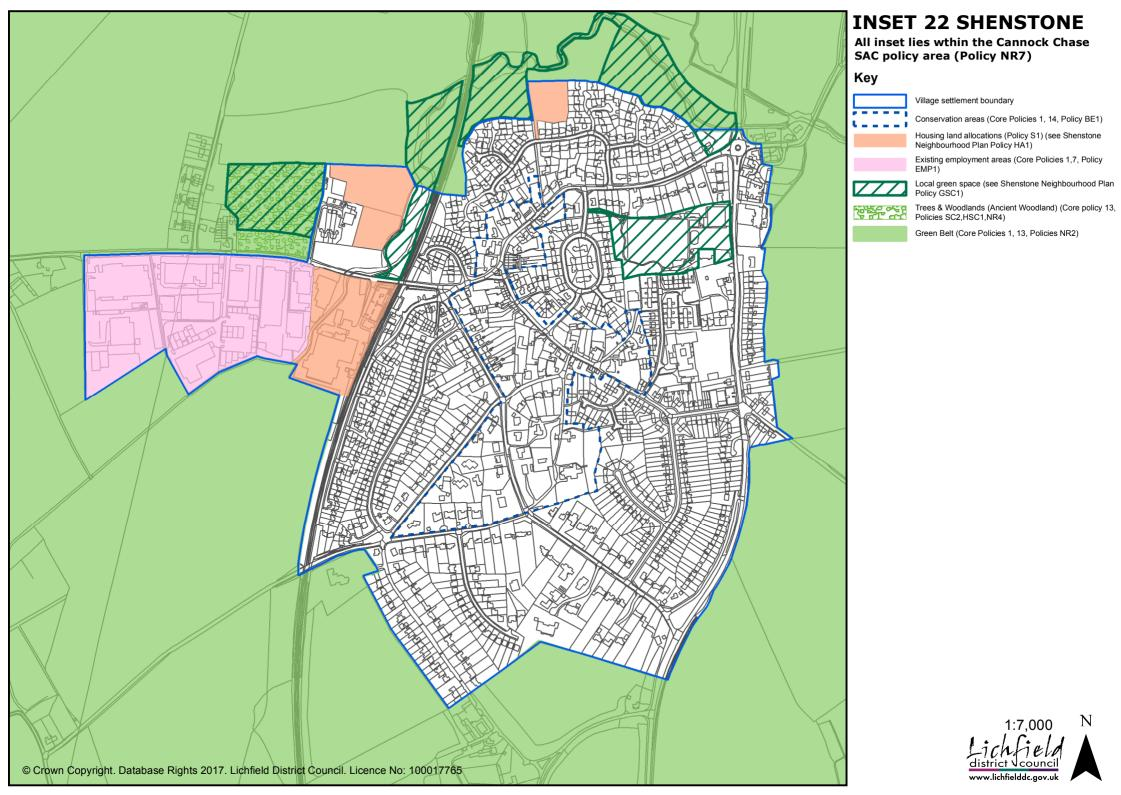


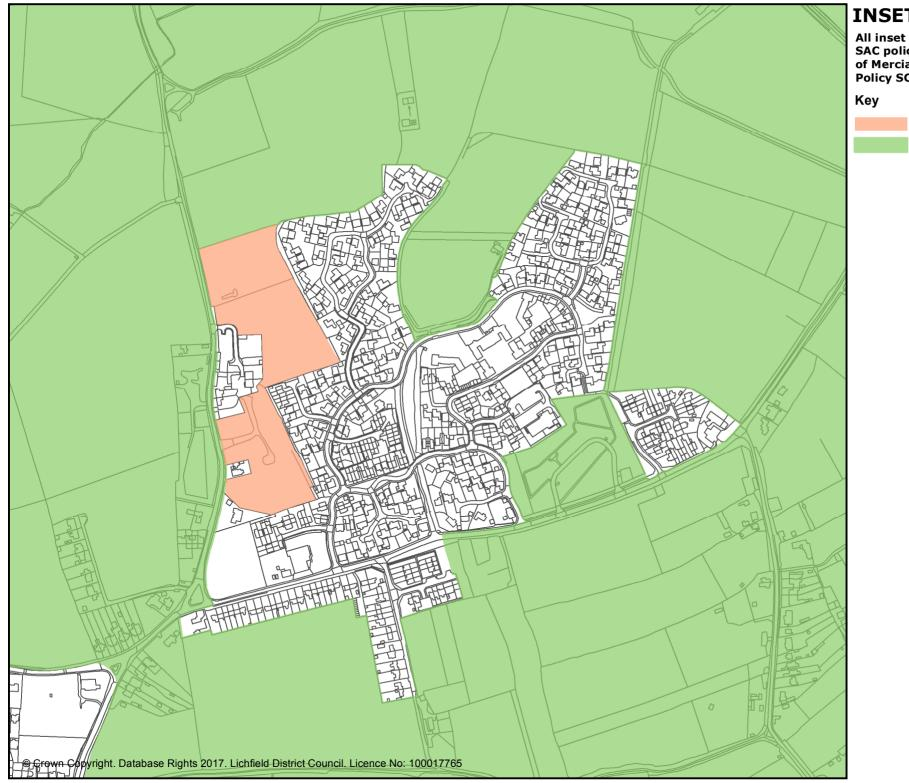


INSET 20 LONGDON

All inset lies wthin the Cannock Chase SAC policy area (Policy NR7)







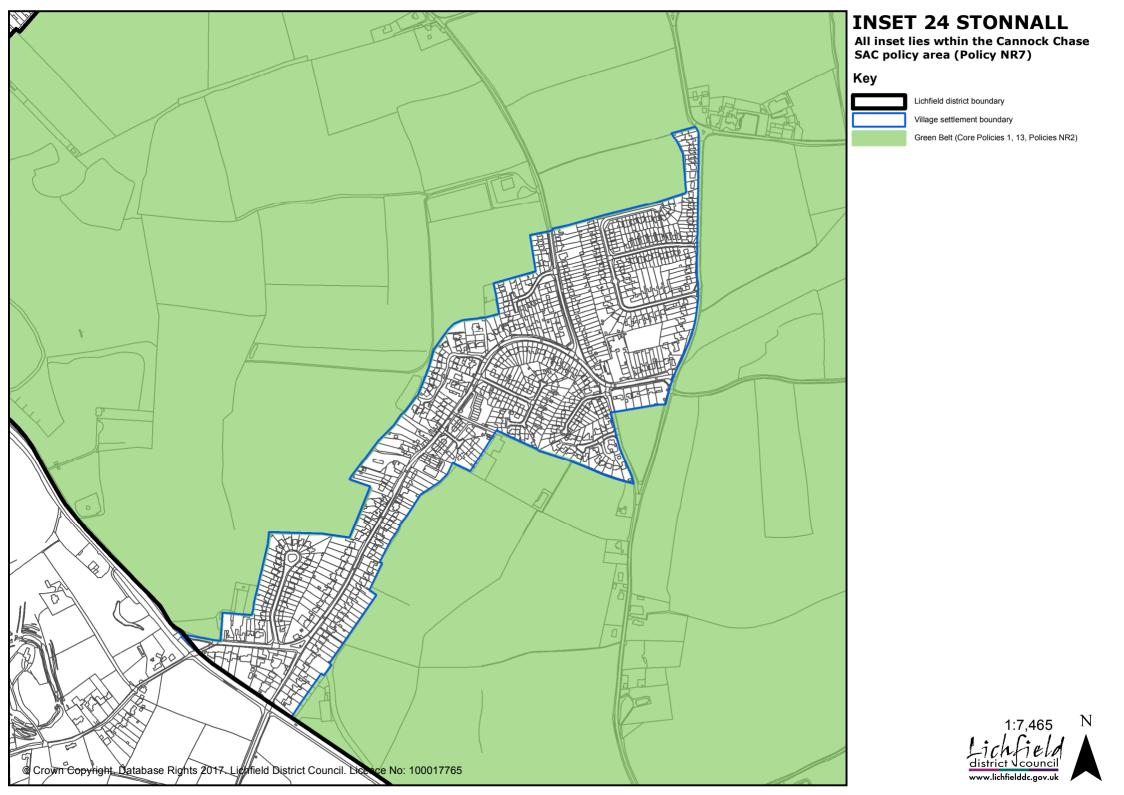
INSET 23 ST MATTHEWS

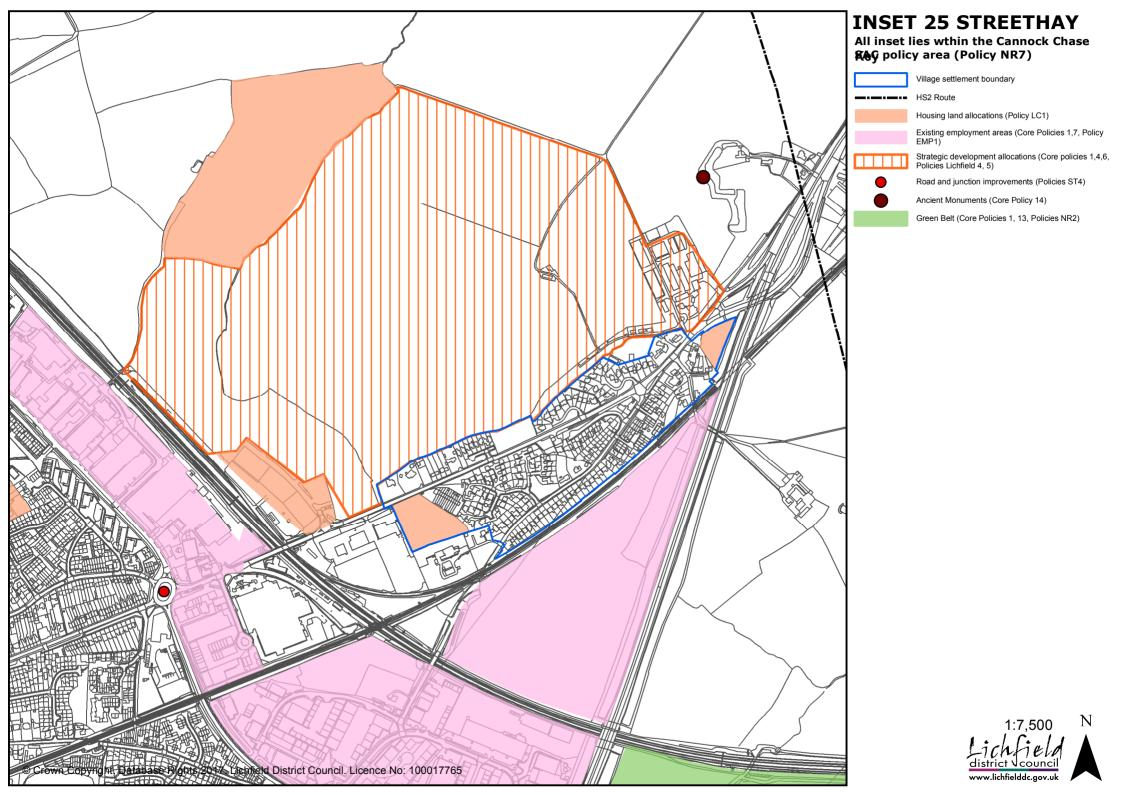
All inset lies wthin the Cannock Chase SAC policy area (Policy NR7) & Forest of Mercia (Core Policies 1, 13, 14, Policy SC2)

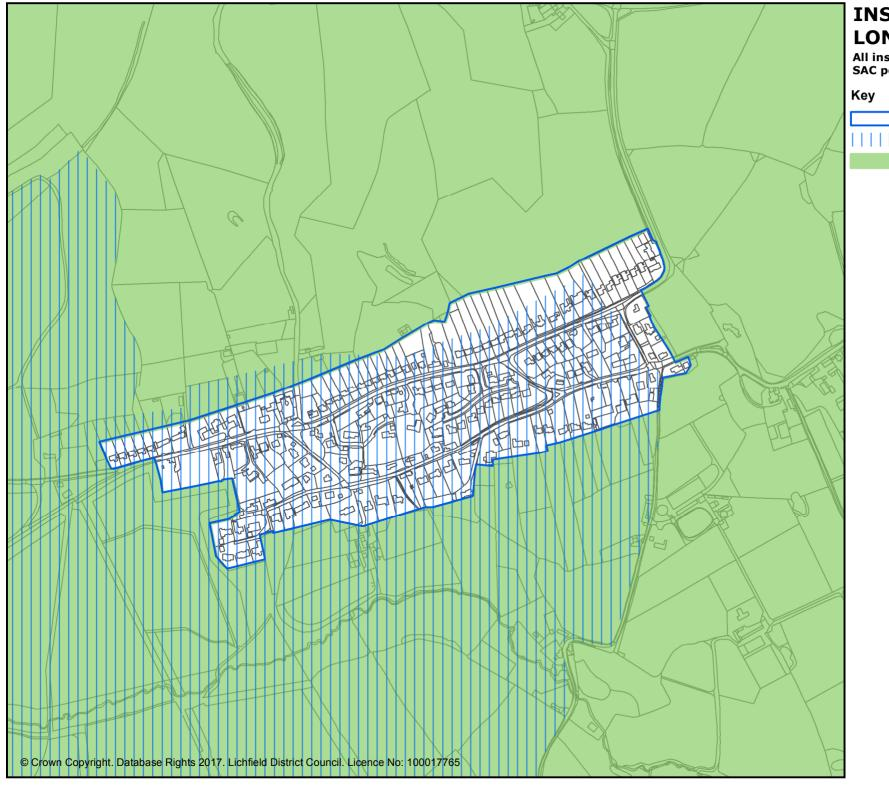
Housing land allocations (Policy B1)

Green Belt (Core Policies 1, 13, Policies NR2, Burntwood 1, B1)









INSET 26 UPPER LONGDON

All inset lies wthin the Cannock Chase SAC policy area (Policy NR7)

Village settlement boundary

Area of Outstanding Natural Beauty (Core Policies 1, 9, Policy NR10)

Green Belt (Core Policies 1, 13, Policies NR2)



